CITY PLAN COMMISSION

THURSDAY, MARCH 7, 2024

Planner: Connor Roberts

FILE NUMBER: Z223-324(CR) DATE FILED: August 22, 2023

LOCATION: Northeast line of Webb Chapel Road, southeast of Larga Drive

COUNCIL DISTRICT: 6

SIZE OF REQUEST: ± 1.309 acres CENSUS TRACT: 48113009802

REPRESENTATIVE: Bryce Green, Ministry Consultants

OWNER/APPLICANT: Esperanza Ministries

REQUEST: An application for a Specific Use Permit for a community

service center on property zoned a CR-D-1 Community Retail District with a D-1 Liquor Control Overlay District and deed

restrictions [Z101-185].

SUMMARY: The purpose of the request is to allow a community service

center on the site.

STAFF RECOMMENDATION: <u>Approval</u> subject to a site plan and conditions.

BACKGROUND INFORMATION:

- The area of request is currently zoned a CR-D-1 Community Retail District with a D-1 Liquor Control Overlay.
- The site is developed with an approximately 14,107-square-foot building that operates as a medical clinic or ambulatory surgical center. The existing use will vacate the site, with an anticipated date before January 1, 2025. Only interior renovations are proposed at this time.
- The following pre-existing deed restrictions are recorded for this site as part of Zoning Case Z101-185:
 - o The following main uses are prohibited:
 - Alcoholic beverage establishment
 - Auto service center
 - A drive-through service lane is only permitted on the southwestern portion of the property adjacent to Webb Chapel Road.
- The proposed community service center will include adult education, ESL, childhood literacy, and early childhood education services.
- Per Section 51A-4.204(7), a community service center is defined as a multi-functional facility where a combination of social, recreational, welfare, health, habilitation, or rehabilitation services are provided to the public. For purposes of this definition, a facility where only business transactions or administrative, educational, school support, counseling, informational, referral, or out-patient medical, dental, or optical treatment services (or any combination of these activities) take place is not considered to be a community service center.

Zoning History:

There have been no zoning cases in the area in the last five years.

Thoroughfares/Streets:

| Thoroughfare/Street | Туре | Existing/Proposed ROW |
|---------------------|---------------------|-----------------------|
| Webb Chapel Road | Community Collector | 60 feet |

Traffic:

The Transportation Development Services Division of the Transportation Department has reviewed the request and determined that it will not significantly impact the surrounding roadway system. Staff will continue review of engineering plans at permitting to comply with city standards.

STAFF ANALYSIS:

Land Use:

| | Zoning | Use | |
|-----------|---------|--|--|
| Site | CR-D-1 | Medical clinic or ambulatory surgical | |
| | | center | |
| Northeast | MF-2(A) | Single family | |
| Southeast | CR | Multi-tenant building; personal service use, general merchandise or food store (≤3,500 sqft) | |
| Southwest | CR | Multifamily | |
| Northwest | LO-1-D | Medical clinic or ambulatory surgical | |
| | | center | |

Land Use Compatibility:

The area of request encompasses a developed lot, including an approximately 14,107 square-foot building currently located within a developed building, 87 parking stalls, and mature landscaping. The property abuts Webb Chapel Road along the southwest, providing two points of ingress and egress and one point of egress-only access. All vehicular access points are gated. A single family neighborhood is separated from the subject site to the northeast by an alley lined on both sides by fence lines.

No changes to the base zoning of CR-D-1 are requested.

The general provisions for a Specific Use Permit in Section 51A-4.219 of the Dallas Development Code specifically state: (1) The SUP provides a means for developing certain uses in a manner in which the specific use will be consistent with the character of the neighborhood; (2) Each SUP application must be evaluated as to its probable effect on the adjacent property and the community welfare and may be approved or denied as the findings indicate appropriate; (3) The city council shall not grant an SUP for a use except upon a finding that the use will: (A) complement or be compatible with the surrounding uses and community facilities; (B) contribute to, enhance, or promote the welfare of the area of request and adjacent properties; (C) not be detrimental to the public health, safety, or general welfare; and (D) conform in all other respects to all applicable zoning regulations and standards. The regulations in this chapter have been established in accordance with a comprehensive plan for the purpose of promoting the health, safety, morals, and general welfare of the city. Staff finds that this application for a Specific Use

Z223-324(CR)

Permit meets the approval criteria for SUPs as established by Section 51A-4.219 of the Dallas Development Code.

Staff supports the request due to the continuity of similar land use intensity on site and compatibility in land use intensity with surrounding uses along Webb Chapel Road. Additionally, staff supports the proposed compliance with all other applicable provisions of the Dallas Development Code.

Landscaping:

Landscaping will be provided in accordance with the landscaping requirements in Article X, as amended.

Parking:

The Dallas Development Code requires off-street parking for a community service center to be provided for at a ratio of 1 space per 200 square feet. Based on this ratio, 71 parking spaces are required. 87 parking spaces are accounted for on site.

Market Value Analysis:

Market Value Analysis (MVA), is a tool to aid residents and policy-makers in understanding the elements of their local residential real estate markets. It is an objective, data-driven tool built on local administrative data and validated with local experts. The analysis was prepared for the City of Dallas by The Reinvestment Fund. Public officials and private actors can use the MVA to more precisely target intervention strategies in weak markets and support sustainable growth in stronger markets. The MVA identifies nine market types (A through I) on a spectrum of residential market strength or weakness. As illustrated in the attached MVA map, the colors range from purple representing the strongest markets (A through C) to orange, representing the weakest markets (G through I). The area of request is currently in an "E" MVA area.

List of Officers

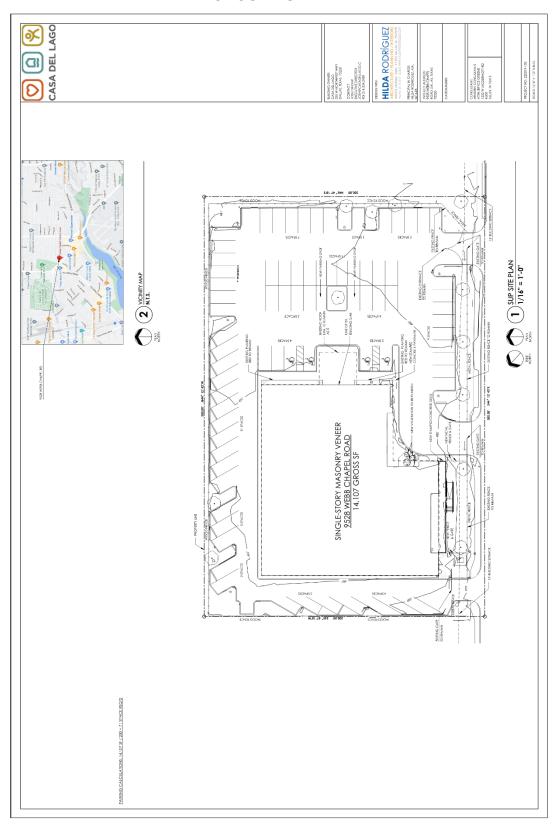
Esperanza Ministries

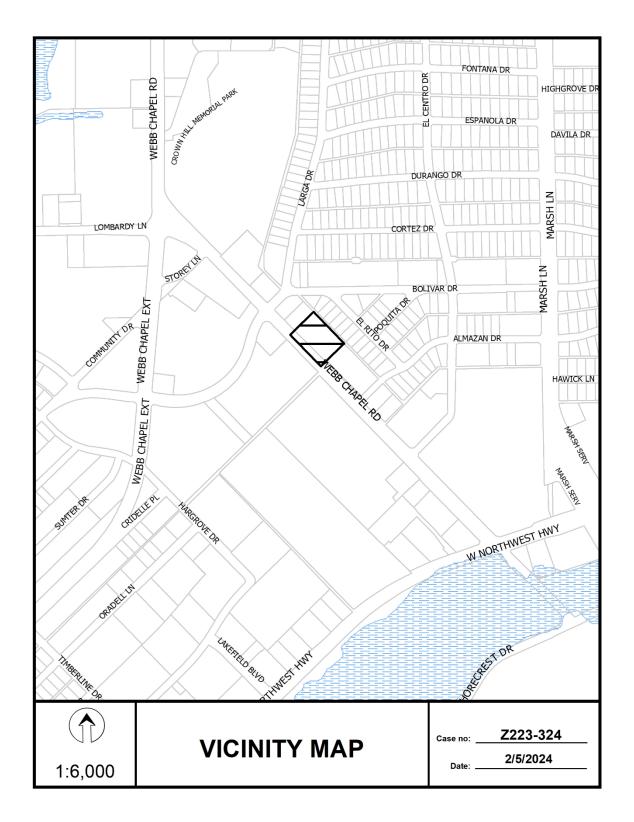
Eliot Kerlin
Pat Sargent
Dr. Mark Newcomer
Jaime Fernandez
Kay Gabrysch
Rev. Ricardo Brambila

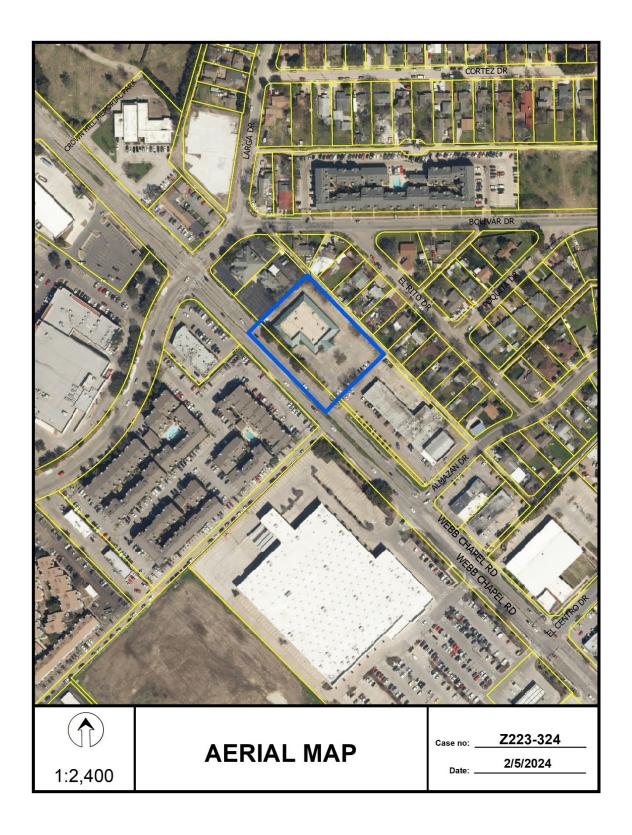
PROPOSED CONDITIONS

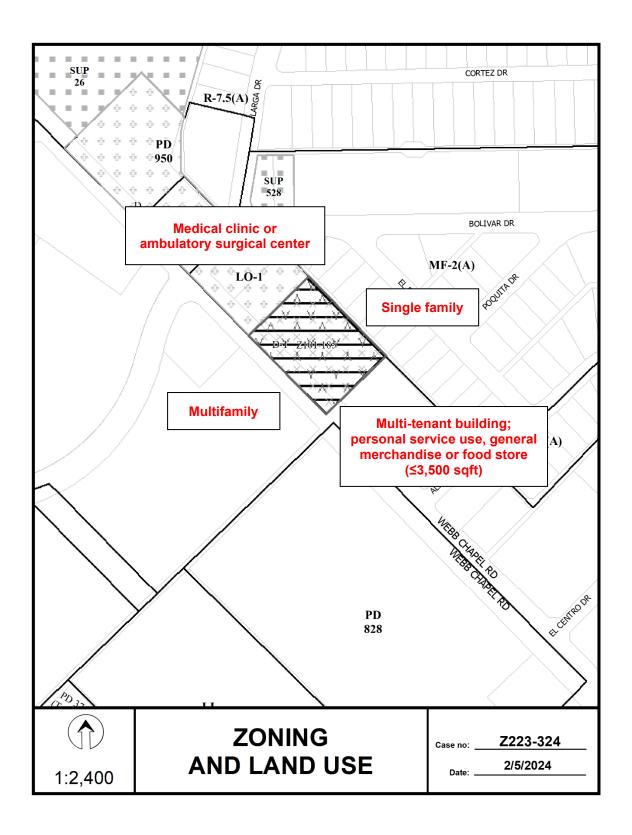
- 1. <u>USE</u>: The only use authorized by this specific use permit is a community service center.
- 2. <u>SITE PLAN</u>: Use and development of the Property must comply with the attached site plan
- 3. TIME LIMIT: This specific use permit has no expiration date.
- 4. <u>HOURS OF OPERATION</u>: The community service center and offices may be open to the public between 8:30 a.m. and 8:30 p.m., Monday through Thursday. Office hours may only be between 9:00 a.m. and 5:00 p.m. on Friday.
- 5. <u>MAINTENANCE</u>: The Property must be properly maintained in a state of good repair and neat appearance.
- 6. <u>GENERAL REQUIREMENTS</u>: Use of the Property must comply with all federal and state laws and regulations, and with all ordinances, rules, and regulations of the City of Dallas.

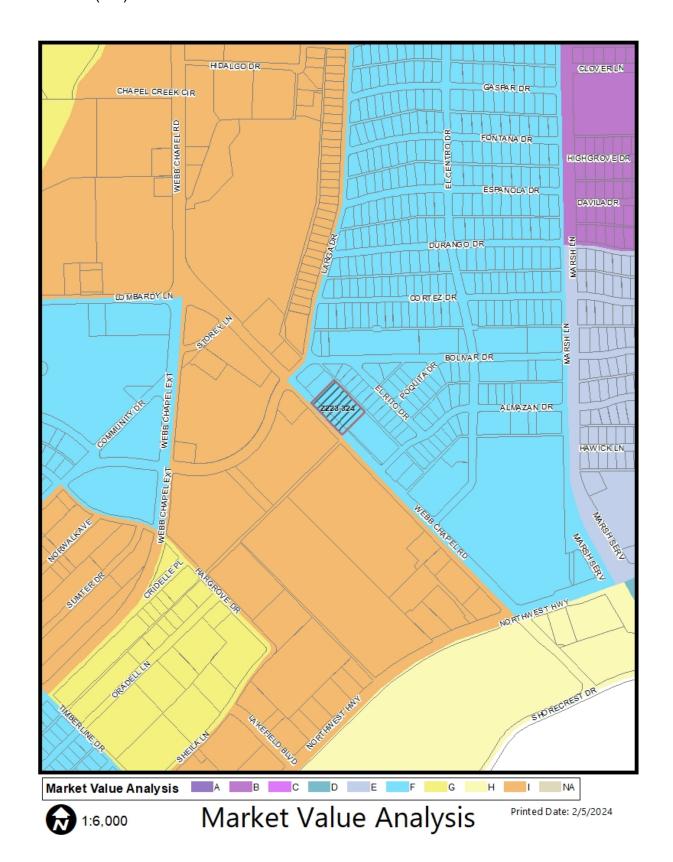
PROPOSED SITE PLAN



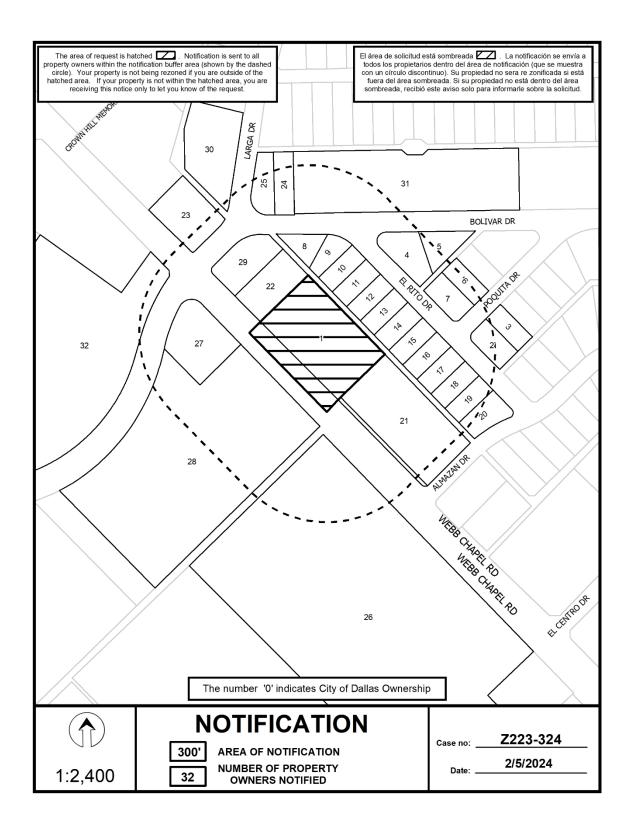








9-11



02/05/2024

Notification List of Property Owners Z223-324

32 Property Owners Notified

| Label # | Address | | Owner |
|---------|---------|-----------------|---|
| | 1 | 9528 | WEBB CHAPEL RD ESPERANZA MINISTRIES |
| 2 | 3534 | POQUITA DR | PRESAS DAVID & LILIA |
| 3 | 3538 | POQUITA DR | TRAN HOA VAN |
| 4 | 3534 | BOLIVAR DR | PEREZ RIGOBERTO & DIANA |
| 5 | 3538 | BOLIVAR DR | ALVARADO HECTOR C & |
| 6 | 3539 | POQUITA DR | LOVO JOSUE RIOS |
| 7 | 3535 | POQUITA DR | SOTO JOSE & MIRIAN |
| 8 | 3512 | BOLIVAR DR | SAVAGE DWIGHT E |
| 9 | 9555 | EL RITO DR | RODRIGUEZ JOSE & |
| 10 | 9551 | EL RITO DR | HERNANDEZ JESUS & MARIA |
| 11 | 9547 | EL RITO DR | JASSO APOLONIO |
| 12 | 9541 | EL RITO DR | CANTU MARTIN R RAMIREZ & NORA A RAMIREZ |
| 13 | 9537 | EL RITO DR | GARCIA ISMAEL & ADRIANA |
| 14 | 9531 | EL RITO DR | RODRIGUEZ JOSE M |
| 15 | 9527 | EL RITO DR | SANCHEZ DORA & |
| 16 | 9523 | EL RITO DR | RAZO OTILIO |
| 17 | 9519 | EL RITO DR | AVILA JEREMIAS RIOS & |
| 18 | 9515 | EL RITO DR | Taxpayer at |
| 19 | 9511 | EL RITO DR | MANRIQUEZ JAVIER & ALEJANDRINA |
| 20 | 9505 | EL RITO DR | PESCADOR JUAN & |
| 21 | 9500 | WEBB CHAPEL RD | LY KUVENG |
| 22 | 9616 | WEBBS CHAPEL RD | BROWN J HAL MD |
| 23 | 9640 | WEBB CHAPEL RD | EMBOSSED HORN INC |
| 24 | 3507 | BOLIVAR DR | JUAREZ JOSE |
| 25 | 3503 | BOLIVAR DR | Taxpayer at |
| 26 | 9461 | WEBB CHAPEL RD | SAMS REAL ESTATE BUSINESS TRUST |

Z223-324(CR)

02/05/2024

| Label # | Address | | Owner |
|---------|---------|-------------------|--------------------------------|
| 27 | 9625 | WEBB CHAPEL RD | CENTURY 9625 LLC |
| 28 | 9494 | LARGA DR | CHAPEL OAKS APARTMENTS I LLC & |
| 29 | 9620 | WEBB CHAPEL RD | BROWN J HAL |
| 30 | 9511 | LARGA DR | DHFFS PROPERTIES LLC |
| 31 | 3527 | BOLIVAR DR | MORELIA PARTNERS LLC & |
| 32 | 3460 | WEBB CHAPEL EXTEN | SION MARKET PLACE AT WEBB |