#### **CITY PLAN COMMISSION**

THURSDAY, MARCH 7, 2024

Planner: Wilson Kerr

FILE NUMBER: Z223-334(WK) DATE FILED: September 13, 2023

**LOCATION:** Between Lomax Drive and Wimbledon Way

**COUNCIL DISTRICT**: 5

OWNER/APPLICANT:

SIZE OF REQUEST: Approx. 30,000 sf CENSUS TRACT: 48113008500

Pamela Jefferson [Sole Owner]

**REQUEST:** An application for a Specific Use Permit for a child-care facility

on property zoned an R-7.5(A) Single Family District.

**SUMMARY:** The purpose of the request is to allow a child-care facility on

the site.

STAFF RECOMMENDATION: Approval for a ten-year period with eligibility for

automatic renewal for additional five-year periods,

subject to a site plan and conditions.

#### **BACKGROUND INFORMATION:**

- The area of request is within an R-7.5(A) Single Family District.
- The request is for a new SUP. The previous SUP No. 1285 lapsed.
- The lot has frontage on Forney Road.

#### **Zoning History:**

There have been no zoning cases in the area in the past five years.

# **Thoroughfares/Streets:**

Thoroughfare/Street	Туре	Existing/Proposed ROW
Forney Road	Community Collector	80'

#### Traffic:

The Transportation Development Services Division of the Transportation Department has reviewed the request and determined that it will not significantly impact the surrounding roadway system. Staff will continue review of engineering plans at permitting to comply with city standards.

#### **STAFF ANALYSIS:**

#### **Land Use:**

	Zoning	Land Use	
Site	R-7.5(A)	Child Care	
North	PD No. 822	School	
East	R-7.5(A	Single family	
South	R-7.5(A)	Single family	
West	R-7.5(A)	Single family	

### **Land Use Compatibility:**

The request site is within an R-7.5(A) Single Family District and is currently occupied by the applicant. The R-7.5(A) District allows for child-care facility uses with a specific use permit.

Other uses surrounding the area of request include single family residential to the east, west, and south, and a school to the north. The child-care use on the site is complimentary to the community services developments that have previously occurred along Forney Road.

The general provisions for a Specific Use Permit in Section 51A-4.219 of the Dallas Development Code specifically state: (1) The SUP provides a means for developing certain uses in a manner in which the specific use will be consistent with the character of the neighborhood; (2) Each SUP application must be evaluated as to its probable effect on the adjacent property and the community welfare and may be approved or denied as the findings indicate appropriate; (3) The city council shall not grant an SUP for a use except upon a finding that the use will: (A) complement or be compatible with the surrounding uses and community facilities; (B) contribute to, enhance, or promote the welfare of the area of request and adjacent properties; (C) not be detrimental to the public health, safety, or general welfare; and (D) conform in all other respects to all applicable zoning regulations and standards. The regulations in this chapter have been established in accordance with a comprehensive plan for the purpose of promoting the health, safety, morals, and general welfare of the city. The child-care use will be complimentary to the surrounding area and serve the existing community.

### Landscaping:

Landscaping will be provided in accordance with the landscaping requirements in Article X, as amended.

## Parking:

Per code, the parking for a child-care facility is 1 space per 500 square feet of floor area unless otherwise determined in the SUP. The applicant is requesting four parking spaces on the site.

#### **Market Value Analysis:**

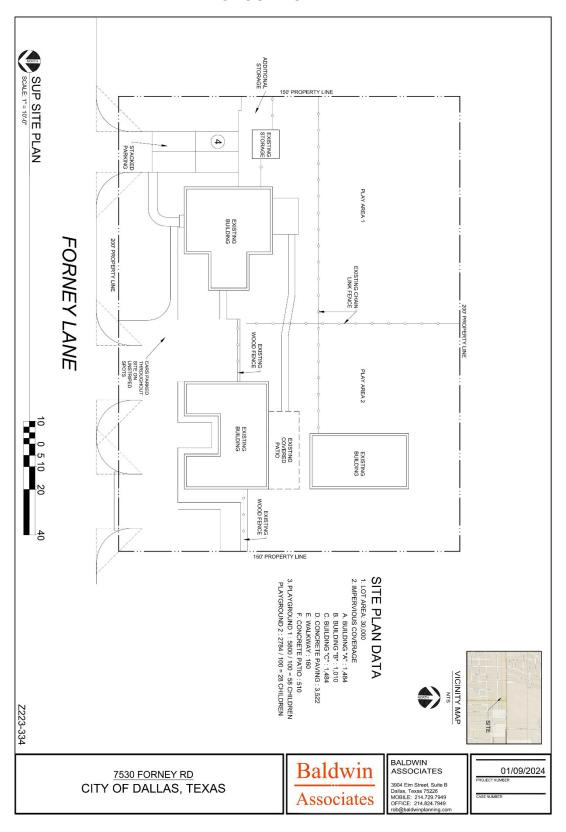
Market Value Analysis (MVA), is a tool to aid residents and policy-makers in understanding the elements of their local residential real estate markets. It is an objective, data-driven tool built on local administrative data and validated with local experts. The analysis was prepared for the City of Dallas by The Reinvestment Fund. Public officials and private actors can use the MVA to more precisely target intervention strategies in weak markets and support sustainable growth in stronger markets. The MVA identifies nine market types (A through I) on a spectrum of residential market strength or weakness. As illustrated in the attached MVA map, the colors range from purple representing the strongest markets (A through C) to orange, representing the weakest markets (G through I). The area of request is currently in an "H" MVA area that extends to the south, east, and west. North of the request area across Forney Road is an "F" MVA cluster.

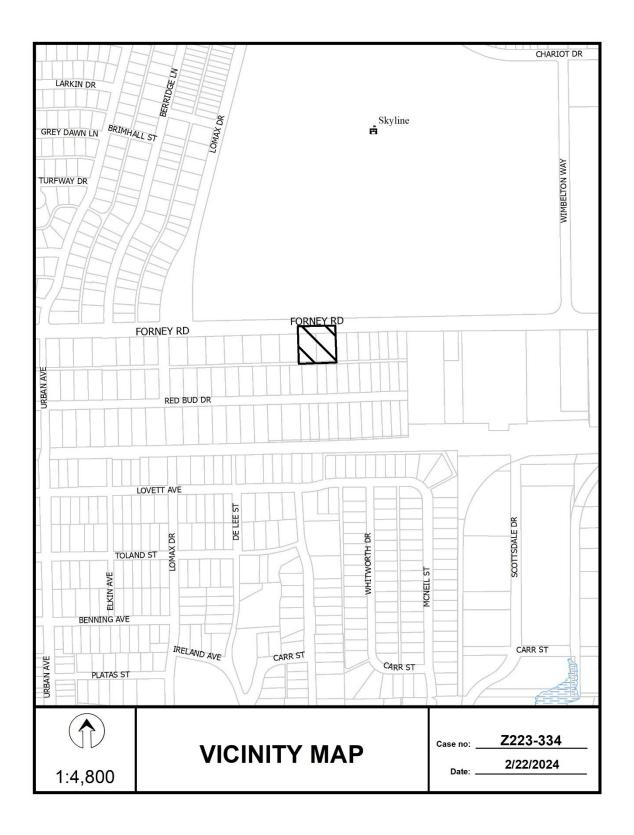
#### PROPOSED CONDITIONS

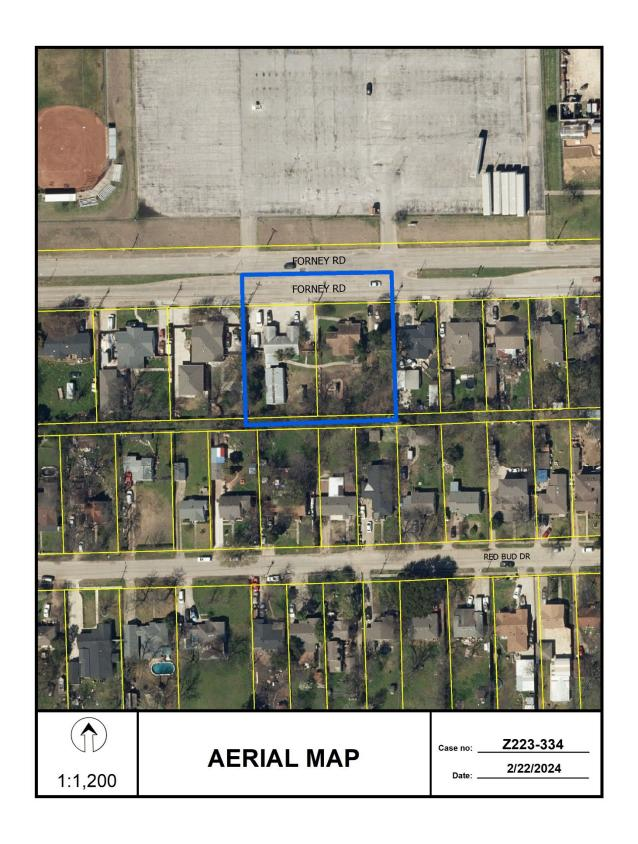
- 1. <u>USE</u>: The only use authorized by this specific use permit is a child-care facility.
- 2. <u>SITE PLAN</u>: Use and development of the property must comply with the attached site plan.
- 3. <u>TIME LIMIT</u>: This specific use permit expires on (ten years from the passage of this ordinance), and is eligible for automatic renewal for additional five-year periods pursuant to Section 51A-4.219 of the Dallas City Code, as amended. In order for automatic renewal to occur, the Property owner must file a complete application for automatic renewal with the director before the expiration of the current period. Failure to timely file a complete application will render this specific use permit ineligible for automatic renewal. (Note: The Code currently provides that applications for automatic renewal must be filed after the 180th but before the 120th day before the expiration of the current specific use permit period. The Property owner is responsible for checking the Code for possible revisions to this provision. The deadline for application for automatic renewal is strictly enforced.)
- 4. <u>DRIVE</u>: A circular drive or similar area must be provided for the off-street loading and unloading of children in the location shown on the attached site plan.
- 5. <u>FENCING</u>: The outdoor play area must be enclosed by a minimum four-foot-high fence, as shown on the attached site plan.
- 6. <u>HOURS OF OPERATION</u>: The child-care facility may only operate between 6:00 a.m. and 6:00 p.m., Monday through Friday.
- 7. FLOOR AREA: Maximum floor area is 3,978 square feet.
- 8. <u>INGRESS AND EGRESS</u>: Ingress and egress must be provided in the location shown on attached site plan. No other ingress or egress is permitted.
- 9. <u>PARKING</u>: A minimum of four off-street parking spaces must be provided in the location shown on the attached site plan
- 10. <u>SCREENING</u>: A minimum six-foot-high solid screening fence must be provided as shown on the attached site plan. Parking areas adjacent to residential uses must be screened with a minimum six-foot-high solid screening fence.
- 11. <u>MAINTENANCE</u>: The property will be adequately maintained in good repair and neat appearance.

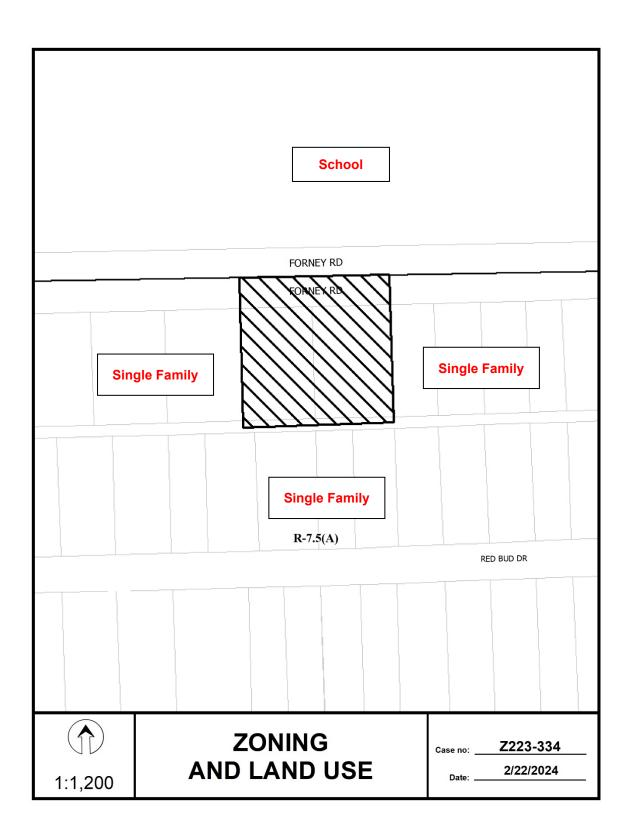
12. <u>GENERAL REQUIREMENTS</u>: Use of the Property must comply with all federal and state laws and regulations, and with all ordinances, rules, and regulations of the City of Dallas.

## **PROPOSED SITE PLAN**





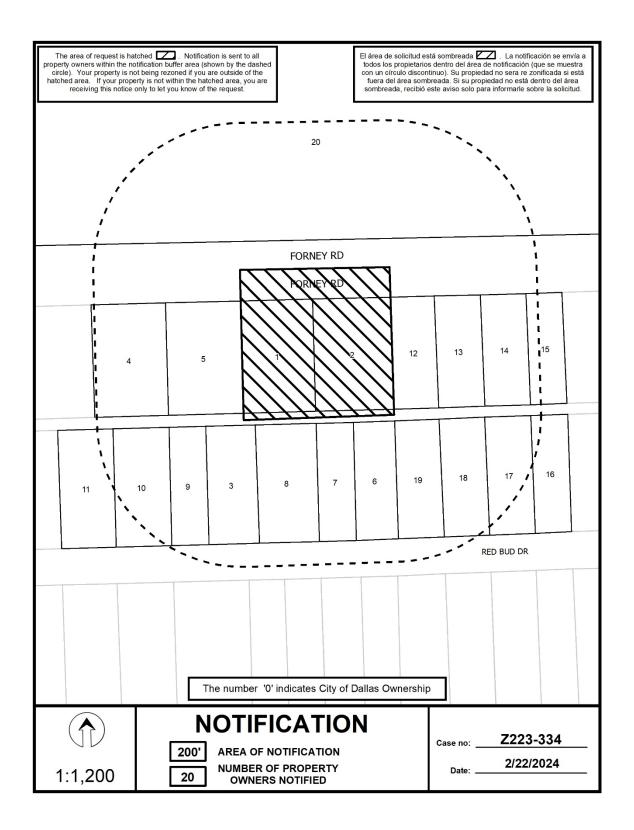






1:4,800

Market Value Analysis



12/22/2023

# Notification List of Property Owners Z223-334

# 20 Property Owners Notified

Label #	Address		Owner
1	7530	FORNEY RD	JEFFERSON ROY L &
2	7538	FORNEY RD	JEFFERSON ROY
3	7523	RED BUD DR	DELEON MARIA
4	7514	FORNEY RD	SUCHIL ISIDRO
5	7522	FORNEY RD	ISDRO SUCHIL
6	7539	RED BUD DR	BE ZE INVESTMENTS LLC SERIES 23
7	7535	RED BUD DR	ESPARZA FELICIANO LOZANO
8	7531	RED BUD DR	RODRIGUEZ MARIO J RODRIGUEZ
9	7519	RED BUD DR	MOORE REIKO S EST
10	7509	RED BUD DR	LOPEZ ROGER
11	7507	RED BUD DR	GUAJARDO DARIO RAY
12	7602	FORNEY RD	Taxpayer at
13	7608	FORNEY RD	AGUILAR JUAN
14	7612	FORNEY RD	RODRIGUEZ JOSE ADRIAN
15	7616	FORNEY RD	SANCHEZ FLORENTINO
16	7617	RED BUD DR	DELRIO ARTURO &
17	7611	RED BUD DR	HERRERA REYES &
18	7607	RED BUD DR	MOLINA JORGE & IRENE
19	7603	RED BUD DR	RAMOS FERNANDO
20	7777	FORNEY RD	Dallas ISD