CITY PLAN COMMISSION

THURSDAY, JULY 10, 2025

ZONING: R-7.5(A)

RECORD NO.: PLAT-25-000026 (S245-190) SENIOR PLANNER: Sharmila Shrestha

LOCATION: between Clearfield Road and Prairie Creek Road, north of Fireside Drive

DATE FILED: June 12, 2025

CITY COUNCIL DISTRICT: 8

SIZE OF REQUEST: 2.713-acres

APPLICANT/OWNER: Ernesto Guzman and Alma Judith Guzman

REQUEST: An application to create one 2.713-acre (118,163-square foot) lot from a tract of land in City Block 7939 on property located between Clearfield Road and Prairie Creek Road, north of Fireside Drive.

SUBDIVISION HISTORY: There has been no recent platting activity within close proximity to this request.

STAFF RECOMMENDATION: Section 51A-8.503 states that "lots must conform in width, depth and area to the pattern already established in the adjacent areas, having due regard to the character of the area, its particular suitability for development, and taking into consideration the natural topography of the ground, drainage, wastewater facilities, and the proposed layout of the streets."

The lot is being created from a tract of land; therefore, it does not qualify for a residential replat and can be approved on the consent agenda.

• The properties to the north, east, south, and west of the present request have areas ranging in size from 8,228 square feet to 106,153 square feet and is zoned R-7.5(A) Single Family District. (*Refer to the existing area analysis map and aerial map*)

The request lies in R-7.5(A) Single Family District which has a minimum lot area requirement of 7,500 square feet. The request is to create one 2.713-acre (118,163-square foot) lot.

Staff concludes that there is not an established lot pattern in the adjacent areas, and the request complies with the requirements of Section 51A-8.503 and R-7.5(A) Single Family District; therefore, staff recommends approval of the request subject to compliance with the following conditions:

General Conditions:

- 1. The final plat must conform to all requirements of the Dallas Development Code, Texas Local Government Code, Texas Land Surveying Practices Act and the General Rules and Regulations of the Texas Board of Land Surveying.
- 2. Department of Development Services, Engineering Division must verify that the plat conforms with the water, wastewater, and easement requirements under the provisions of Chapter 49 of the Dallas City Code.

- 3. Compliance with all plans, contracts, ordinances, and requirements of the City of Dallas. *Section 51A-8.102(a), (b), (c), and (d)*
- 4. The number and location of fire hydrants must comply with the Dallas Fire Code.
- 5. Any new or existing structure may not extend across new property lines. *Section 51A-8.503(e)*
- 6. On the final plat, all easement abandonments, and ROW abandonments must be by separate instrument with the recording information shown on the face of the plat. A release from the Real Estate Division is required prior to the plat being submitted to the Chairman for signature.
- 7. On the final plat, include two boundary corners tagged with these coordinates: "Texas State Plane Coordinate System, North Central Zone, North American Datum of 1983 on Grid Coordinate values, No Scale and no Projection."
- 8. On the final plat, monument all set corners per the Monumentation Ordinance. Prior to submittal of the final plat for the Chairman's signature. The monuments must be verified by the Chief City Surveyors Office in the Public Works Department. *Section 51A-8.617*
- Provide ALL supporting documentation (i.e. deeds, plats, ordinances, easements...etc) with a completed Final Plat Checklist to the Survey Plat Review Group (SPRG) with the Final Plat Submittal <u>after</u> City Plan Commission Approval.
- 10. Prior to the final plat, submit a tree survey to the Arborist. A release from the arborist is required prior to an early release request or the recordation of the plat, whichever occurs first.
- 11. The number of lots permitted by this plat is one.

Paving & Drainage Conditions:

- 12. Submit a full set of Civil Engineering Plans (drainage, paving, street signage/marking/lighting) prepared per City Standards by a licensed (TX) Professional Engineer to Engineering Division in Room 200, Oak Cliff Municipal Center (i.e. 311T/DP). Additions and alterations to the public infrastructure require approval and may require private development contracts with bonds.51A-8.102 (c); 8.601(b)(4),(5),(6),(7),(8),(9)
- 13. Detention may be required if the capacity of available outfall is not adequate to carry the developed runoff. Section 51A-8.611(c).
- 14. Place a note on the final plat stating "Lot-to-Lot drainage will not be allowed without proper City of Dallas Engineering Division approval" 51A 8.611(e)

Survey (SPRG) Conditions:

- 15. Submit a completed Final Plat Checklist and All Supporting Documentation.
- 16. Show abstract line location.
- 17. On the final plat, dedicate 3-foot barrier easement along thoroughfare.

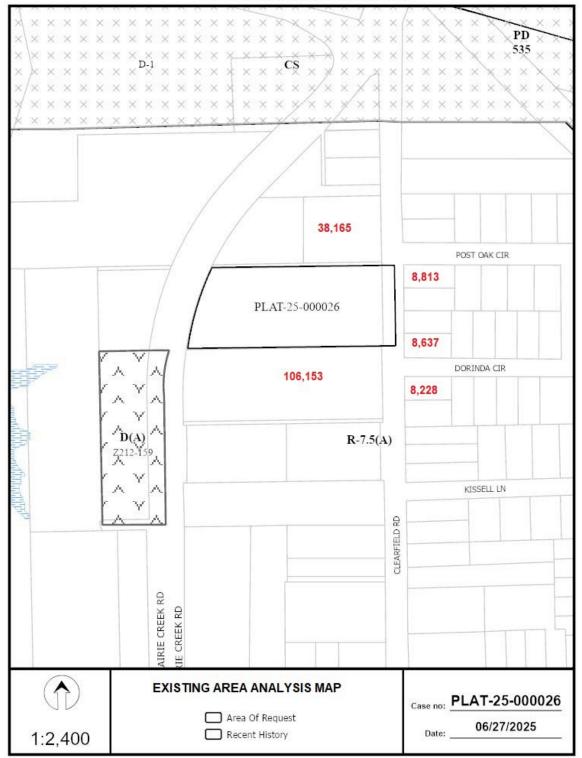
Dallas Water Utilities Conditions:

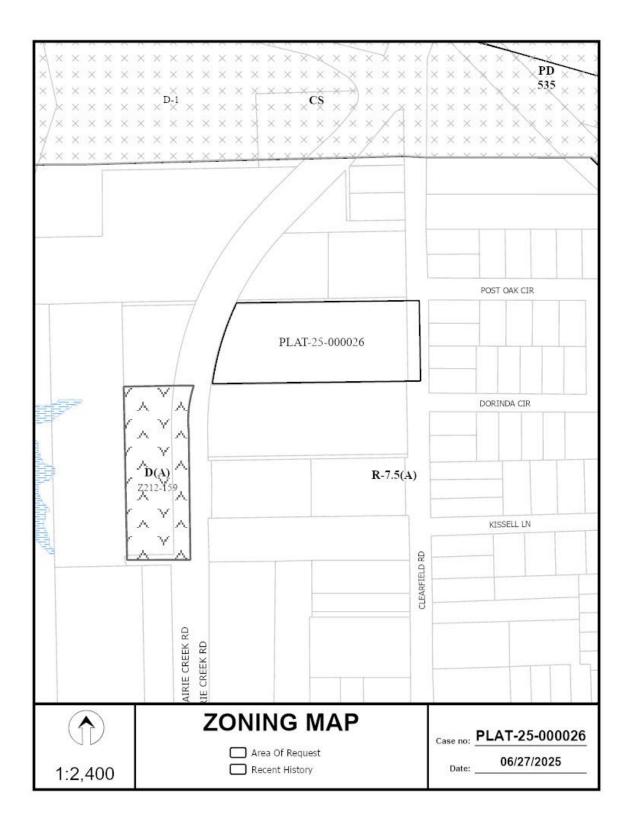
- 18. Additional design information is required for assessment. Site plan must be submitted showing proposed development, building finished floor elevation, development, existing mains – including downstream manhole, and proposed water and wastewater service locations. Submit water/wastewater engineering plans to 320 E. Jefferson Blvd., Room 200, Attention: Water and Wastewater Engineering.
- 19. Water and wastewater main improvements are required by Private Development Contract. Submit water/wastewater Engineering Plans to 320 E. Jefferson Blvd., Room 200, Attention: Water and Wastewater Engineering.
- 20. Existing and any proposed Water and Wastewater Easements must be shown and/or increased to conform to current design standards. **Notice:** Minimum DWU easement size 20' for one utility and 25' for both water and sewer. Larger diameter or deeper mains may require additional width.

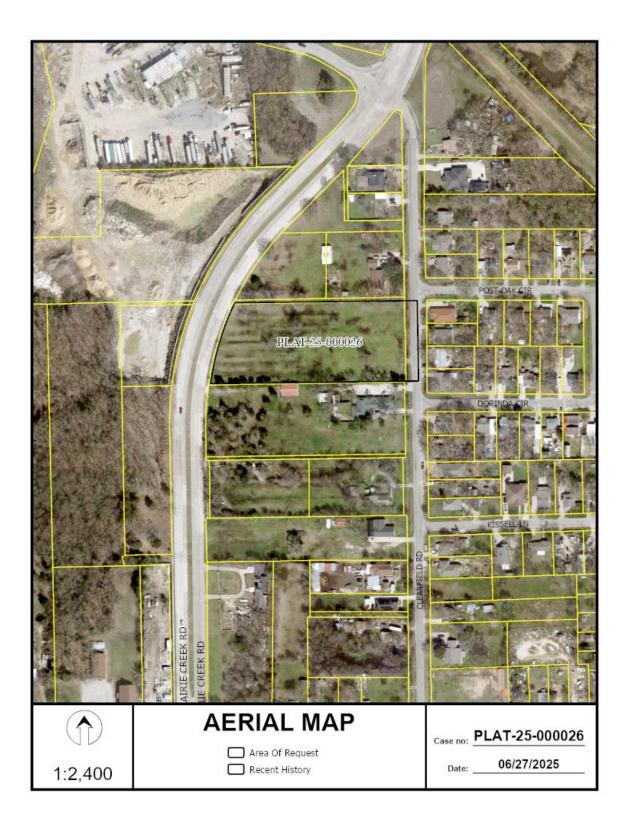
Streetlight/ Street Name Coordinator/ GIS, Lot & Block Conditions:

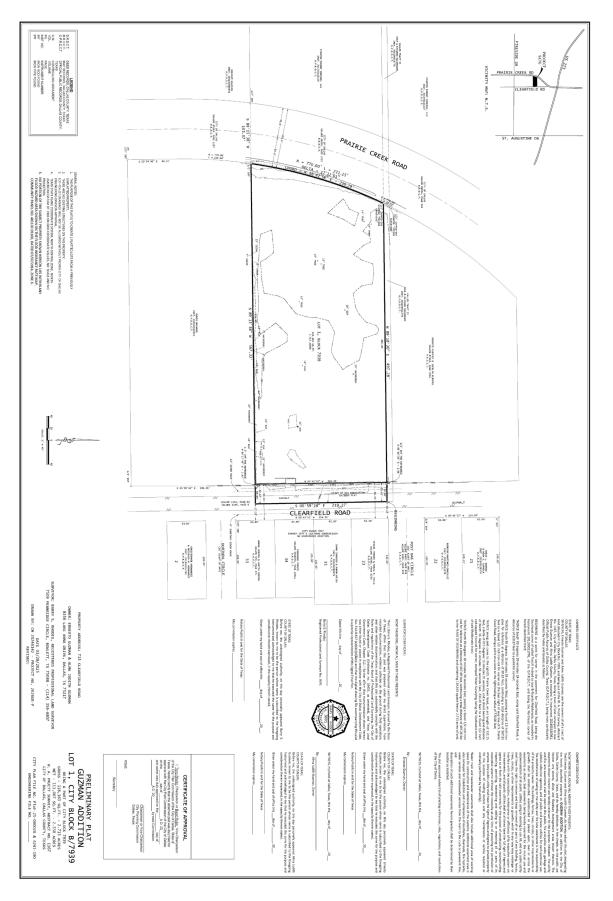
- 21. Additional design information needed to complete review. Provide a brief description of the proposed project and a copy of the preliminary plat to <u>daniel.silva1@dallas.gov</u> to determine street lighting requirements.
- 22. On the final plat, change "Dorinda Circle" to "Dorinda Circle (FKA Post Oak Circle South)".
- 23. On the final plat, change "Post Oak Circle" to "Post Oak Circle (FKA Post Oak Circle North)".
- 24. On the final plat, identify the property as Lot 1 in City Block B/7839.











City Plan Commission Date: 07/10/2025

PLAT-25-000026 (S245-190)