CITY PLAN COMMISSION

THURSDAY, FEBRUARY 6, 2025

FILE NUMBER: S245-071 SENIOR PLANNER: Hema Sharma

LOCATION: Travis Street at Oliver Street, southwest corner

DATE FILED: January 8, 2025 **ZONING:** PD 193 (MF-2)

PD LINK: https://dallascityhall.com/departments/city-attorney/Articles/PDF/Article%20193.pdf

CITY COUNCIL DISTRICT: 14 SIZE OF REQUEST: 0.4890-acres

APPLICANT/OWNER: Mike Giambrone, Giambrone Design District Projects, LLC

REQUEST: application to replat a 0.4890-acre tract of land containing all of Lots 22 through 24 in City Block 2/1529 to create one lot on property located on Travis Street at Oliver Street, southwest corner.

SUBDIVISION HISTORY:

- 1. S245-048 was a request northeast of the present request to replat a 1.2413-acre tract of land containing all of Lots 12 through 16 in City Block1/1531 to create a 17-lot shared access development with lots ranging in size from 0.0471-acre (2,051 square feet) to 0.0957-acre (4,167 square feet) on property located on Travis Street, north of Oliver Street. The request was approved on January 23, 2025 but has not been recorded.
- 2. S245-047 was a request northeast of the present request to replat a 0.9298-acre tract of land containing all of Lots 4 through 6 in City Block1/1531 to create a 12-lot shared access development with lots ranging in size from 0.0563-acre (2,452 square feet) to 0.0922-acre (4,017 square feet) on property located on Cole Avenue, south of Armstrong Avenue. The request was approved on January 23, 2025 but has not been recorded.
- 3. S245-041 was a request northeast of the present request and was withdrawn on December 14, 2024.

STAFF RECOMMENDATION: The request complies with the requirements of the PD193 (MF-2); therefore, staff recommends approval of the request subject to compliance with the following conditions:

General Conditions:

- 1. The final plat must conform to all requirements of the Dallas Development Code, Texas Local Government Code, Texas Land Surveying Practices Act and the General Rules and Regulations of the Texas Board of Land Surveying.
- 2. Department of Development Services, Engineering Division must verify that the plat conforms with the water, wastewater, and easement requirements under the provisions of Chapter 49 of the Dallas City Code.

- 3. Compliance with all plans, contracts, ordinances, and requirements of the City of Dallas. Section 51A-8.102(a), (b), (c), and (d)
- 4. The number and location of fire hydrants must comply with the Dallas Fire Code.
- 5. Any new or existing structure may not extend across new property lines. *Section* 51A-8.503(e)
- 6. On the final plat, all easement abandonments, and ROW abandonments must be by separate instrument with the recording information shown on the face of the plat. A release from the Real Estate Division is required prior to the plat being submitted to the Chairman for signature.
- 7. On the final plat, include two boundary corners tagged with these coordinates: "Texas State Plane Coordinate System, North Central Zone, North American Datum of 1983 on Grid Coordinate values, No Scale and no Projection."
- 8. On the final plat, monument all set corners per the Monumentation Ordinance. Prior to submittal of the final plat for the Chairman's signature. The monuments must be verified by the Chief City Surveyors Office in the Public Works Department. Section 51A-8.617
- 9. Provide ALL supporting documentation (i.e. deeds, plats, ordinances, easements...etc) with a completed Final Plat Checklist to the Survey Plat Review Group (**SPRG**) with the Final Plat Submittal <u>after</u> City Plan Commission Approval.
- 10. Prior to the final plat, submit a tree survey to the Arborist. A release from the arborist is required prior to an early release request or the recordation of the plat, whichever occurs first.
- 11. The number of lots permitted by this plat is one.

Paving & Drainage Conditions:

- 12. Submit a full set of Civil Engineering Plans (drainage, paving, street signage/marking/lighting) prepared per City Standards by a licensed (TX) Professional Engineer to Engineering Division in Room 200, Oak Cliff Municipal Center (i.e. 311T/DP). Additions and alterations to the public infrastructure require approval and may require private development contracts with bonds.51A-8.102 (c); 8.601(b)(4),(5),(6),(7),(8),(9)
- 13. Detention may be required if the capacity of available outfall is not adequate to carry the developed runoff. Section 51A-8.611(c).
- 14. Place a note on the final plat stating "Lot-to-Lot drainage will not be allowed without proper City of Dallas Engineering Division approval" 51A 8.611(e)

Right-of way Requirements Conditions:

15. On the final plat, dedicate 7.5 feet of right-of-way (via fee simple) from the established center line of Alley. Section 51A 8.602(c)

- 16. On the final plat, dedicate a minimum 5-foot by 5-foot corner clip (via fee simple or street easement) at the intersection of Travis Street & Oliver Street. Section 51A 8.602(d)(1)
- 17. A larger corner clip may be requested during engineering plan and traffic review to accommodate an adequate turning radius, or to maintain public/traffic appurtenances, within the area of the corner clip. Section 51A 8.602(d)(1), 51A 8.608(a)
- 18. On the final plat, dedicate a 15-foot by 15-foot Alley Sight Easement at the intersection of Oliver Street & the alley. Section 51A-8.602(e)
- 19. Must coordinate with Transportation Department for any traffic signal requirements that are deemed necessary for improving pedestrian accessibility and safety related to site development (Contact Srinivasa Veeramallu with Traffic Signals). 51A-8.606, 51A-8.608

Survey (SPRG) Conditions:

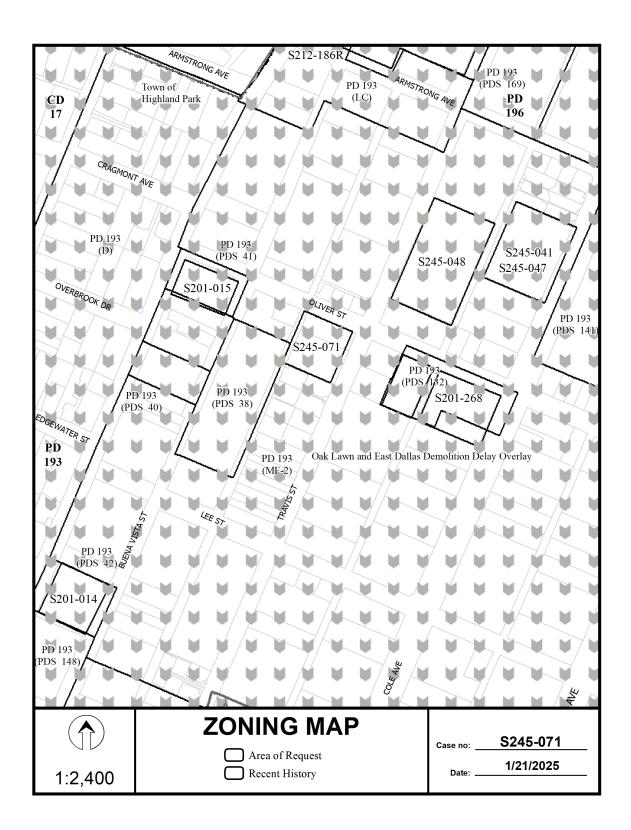
- 20. Prior to final plat, submit a completed final plat checklist and all supporting documents.
- 21. On the final plat, show recording information on all existing easements within 150 feet of the property.

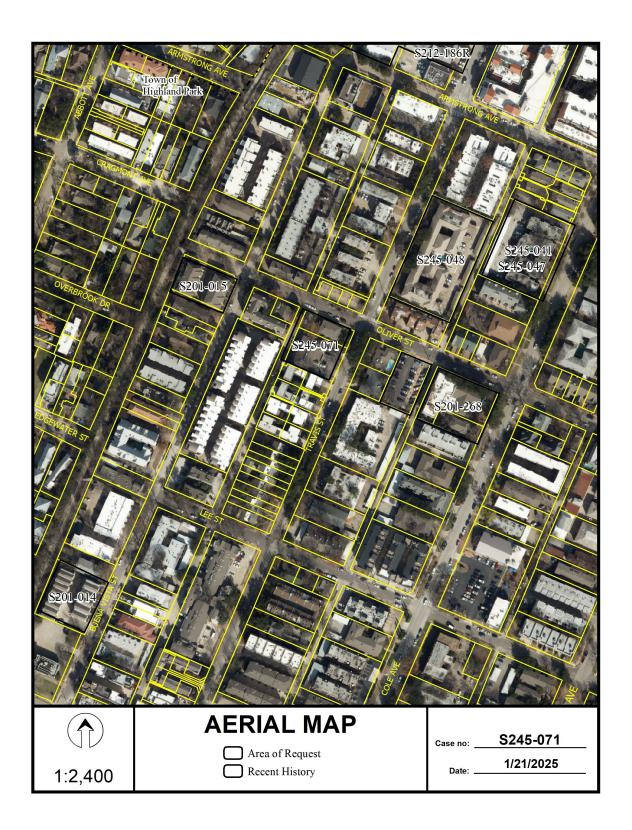
Dallas Water Utilities Conditions:

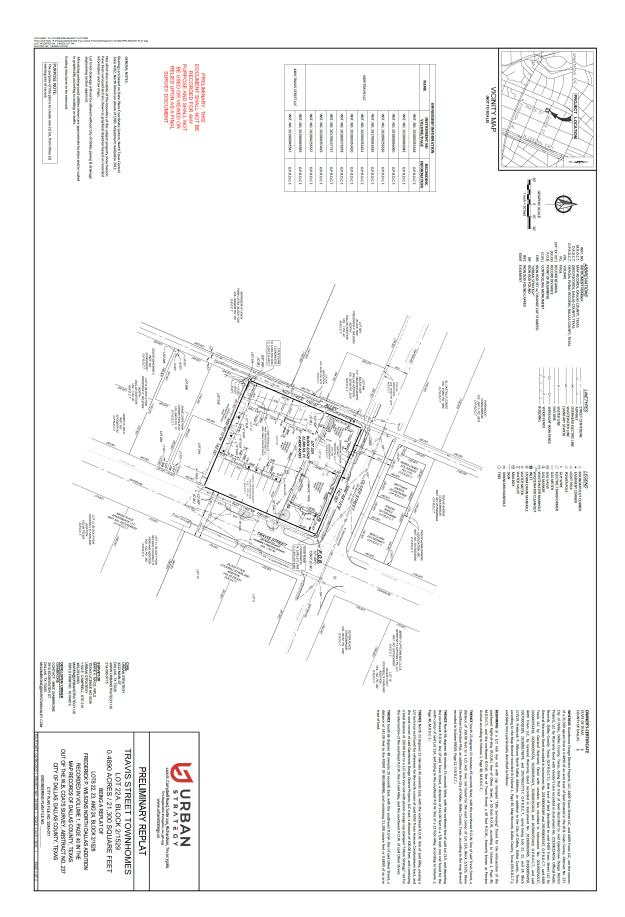
- 22. Additional design information is required for assessment. Site plan must be submitted showing proposed development, building finished floor elevation, development, existing mains including downstream manhole, and proposed water and wastewater service locations. Submit water/wastewater engineering plans to 320 E. Jefferson Blvd., Room 200, Attention: Water and Wastewater Engineering.
- 23. Water and Wastewater main improvements may be required by Private Development Contract. Submit water/wastewater engineering plans to 320 E. Jefferson Blvd., Room 200, Attention: Water and Wastewater Engineering.

Streetlight/ Street Name/ GIS, Lot & Block Conditions:

- 24. Prior to final plat, compliance with City's street lighting standards including illumination standards, material, installation, and activation per Street Design Manual.
- 25. On the final plat, change "Travis Street" to "Travis Street (AKA Travis Avenue FKA Preston Avenue". Section 51A-8.403(a)(1)(A)(xii).
- 26. On the final plat, identify the property as Lot 22A in City Block 2/1529.







FLE SWIET, 2017-000-FREE SWIET-ET T-2000 FLE SWIED CONTROL TO SWIET-ET T-2000 FLE SWIET-ET T-2000-FREE SWIET-ET T-2000 FLE SWIET-ET T-2000-FREE SWIET-ET T-2000-FREE SWIET-ET T-2000 FLE SWIET-ET T-2000-FREE SWIET-ET T-20							
Link holder: Baukhov Spiped	Down to the file the prison which was extended to the designing innument and and percentaged to the Mark hybre excised the same for the perpense and condended more expense and extended to the expense and extended to the percentage of the expense and the	AND TABLE CONTROLLED. AND CONTROLLED. SAND CON	STATE OF TRUSK. COUNT DE DALLAS COUNT DE DALLAS COUNT DE DALLAS COUNT DE DALLAS COUNT DE LANGE AND PARTE, à Mais y Palis, in and iye the said County and Soste, on this day personally appeared Mallas Gambrone. Count is them in the risk is the Sperime motion some in substanced to the Engineer anniument and Statemenhages to me that in bits the consociation and the statemenhages to me that in bits the consociation and the county of the Sperime and County of the Sperimenhages and County of the Sperimen	ACRITICATION HAND AND SAL OF OPECT, the	 Notary Public is and for the said County a man is subscribed to the foregoing Estrument or expressed and in the capacity therein stated at force is a companied. 	Value also and sell-assertic research plad also jackels additional area of webling space for construction and maintenance of the systems. Value also and sell-assertic research plad also jackels additional research sell-assertic research produced and p	ONINTO COLOCION NOW INTERIORE, MODELA, MAN ME TRICK PRESENTS. THAT GRANESS AND
GREAM, NOTE: Branch College, NOTE: Branch College, NOTE: Branch College, Note: Branch					CONTRACTOR SHARE OF THE ASSET	s theday of	SIMPLY DAMA. 9 STATE OF DAMA. 9 LIMAN A lose registered refinitional land surveyor, beroad by the state of treat, affire in but this plat was prepared anoder my direct transvelous. It may received advantage the produce of clinical so in the prepared along field operations and other reliable belommeration, resolvened belommeration, resolvened and prepared along field operations and other reliable belommeration, and the life is plat from the money of the clinical so in the prepared along field operations and other reliable belommeration, and the life is plat of the money of the clinical so in the prepared along field operations and other reliable belommeration, and the life is plat of the money of the clinical so in the prepared along field operations and other reliable belommeration and districts. District the money of the clinical solution and the clinical soli
AND AND STATEDY COLUMN TO THE							
PRELIMINARY REPLAT TRAVIS STREET TOWNHOMES LOT 22A, BLOCK 2/1529 0.4890 ACRES / 21,300 SQUARE FEET BORNES AREALO ORS BEERICK PM, 120,300 SQUARE FEET BORDED NO VOLUME 1, PAGE 40 N. THE MAP PRECORDED NO VOLUME 1, PAGE 40 N. THE MAP PRECORDED SO BOALAS COUNTY, TEVAS OUT OF THE W, 18, COATS SURVEY, ASSTRACT NO. 227 CITY OF DALAS, DALAS COUNTY, TEVAS CITY OF DALAS, DAL	STRANTEGY 130E Compide Road, Suprant Road Typith 130E Compide Road Suprant Road Suprant Road Typith 130E Compide Road Suprant Road S	and Command on C 20 20 21 21 21 21 21 21 21 21 21 21 21 21 21	CERTIFICATION LABEL HERE CERTIFICATION APPROVAL CERTIFICATION APPROVAL Lings Static Consequence or Resentation Visit Contraction of the City from Commission of the City of Dallack, State of Street Approved or the City of Dallack, State of Street Approved or the City of Dallack, State of Street Approved or the City of the Commission of the City of Statistics on the City face Commission of the City of Statistics on the City face Commission of the City of Statistics on the City face Commission of the City of Statistics on the City face Commission of the City of Statistics on the City of Statistics on the City of Statistics of	PLACE COUNTY			