CITY PLAN COMMISSION THURSDAY, NOVEMBER 17, 2022

Planner: Hannah Carrasco

FILE NUMBER: M212-016(HC)

DATE FILED: February 16, 2022

LOCATION: Southwest intersection of Whispering Cedar Drive and Ledbetter Drive

COUNCIL DISTRICT: 3

SIZE OF REQUEST: 87.30 acres CENSUS TRACT: 0165.20

APPLICANT/OWNER: Girls Scouts of Northeast Texas Stem Center of Excellence

REPRESENTATIVE: Rob Baldwin, Baldwin Planning

REQUEST: An application for a minor amendment to an existing

development/landscape plan on property zoned Planned

Development District No. 953.

STAFF RECOMMENDATION: Approval.

Planned Development District No. 953

https://dallascityhall.com/departments/city-attorney/pages/articles-data.aspx?pd=953

Planned Development District No. 953 Exhibits

https://dallascityhall.com/departments/city-attorney/articles/Exhibits/953A.pdf

BACKGROUND INFORMATION:

On January 13, 2016, the Dallas City Council established Planned Development district No. 953 by Ordinance No. 29979.

REQUEST DETAILS:

The applicant is requesting to amend the development/landscape plan to reflect the addition of shade structures, zip lines, an additional building, and a parking surface [Girl Scouts of Northeast Texas Stem Center of Excellence].

This is not a change in zoning request and no changes to the existing zoning standards can be considered. The only purpose of this hearing is to determine if the proposed plan amendment complies with the standards established for minor amendments. The City code requires that if the plan amendment complies with the standards for a minor amendment, the plan shall be approved.

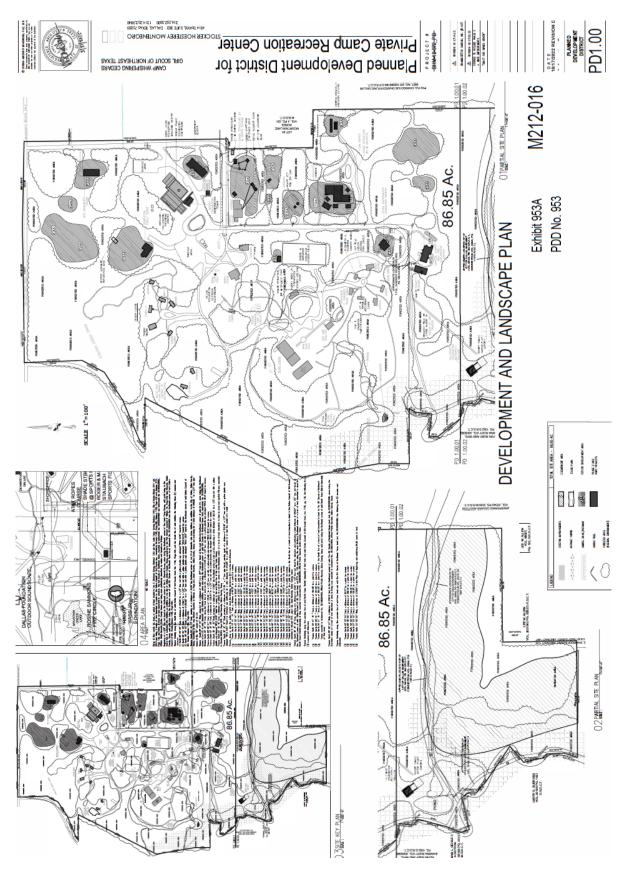
Staff has determined that the request meets the minor amendment criteria for a development/landscape plan and does not violate other applicable code requirements.

List of Officers

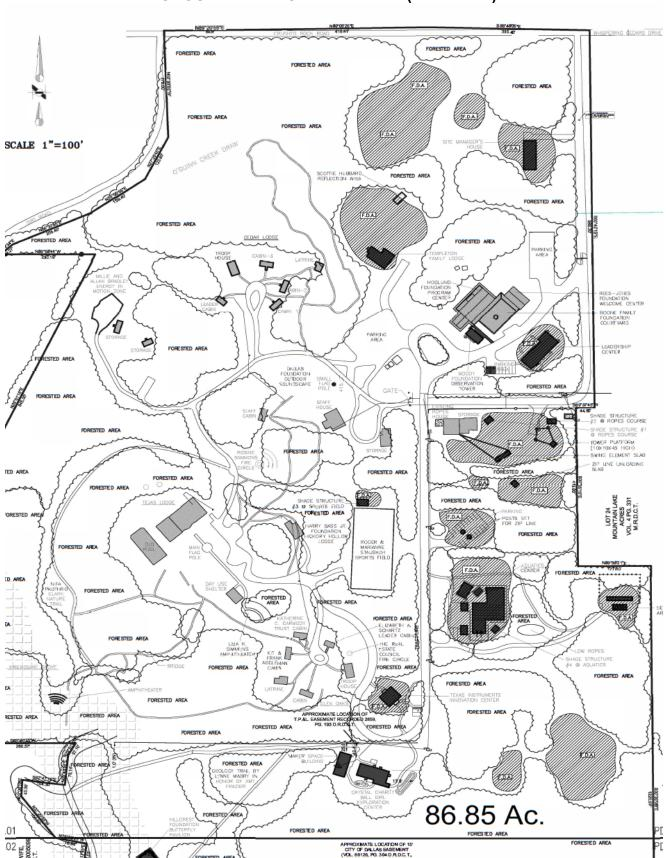
GSNETX Stem Center of Excellence

- Barry Pennet PresidentElizabeth Bull Treasurer
- Lesley Harris Secretary

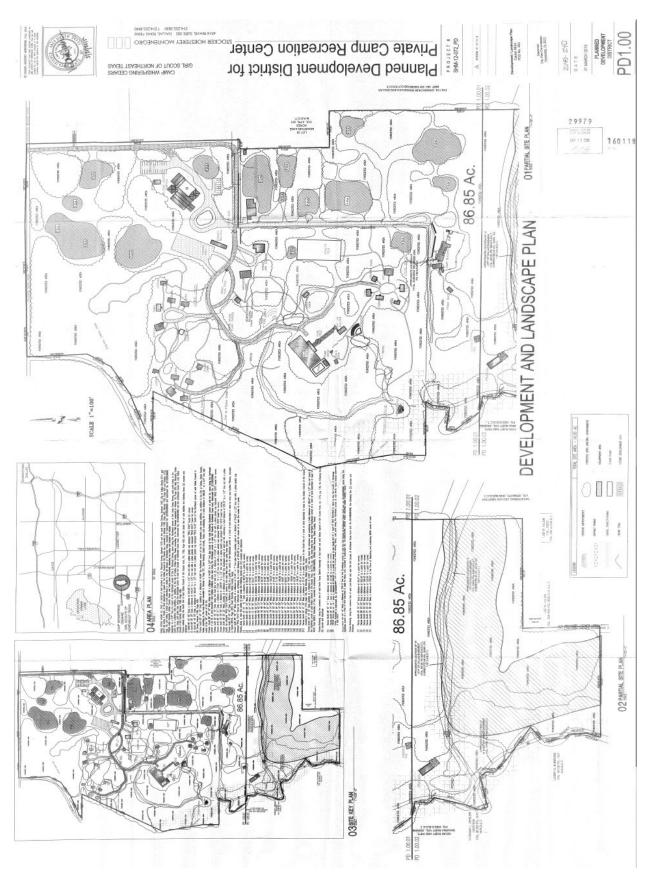
PROPOSED DEVELOPMENT PLAN



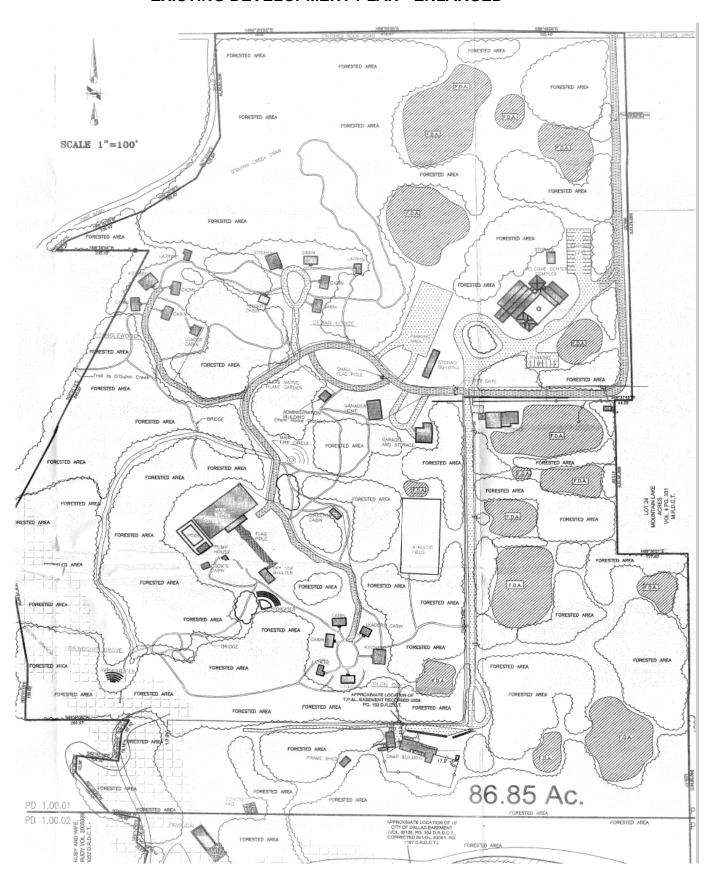
PROPOSED DEVELOPMENT PLAN (DETAILED)



EXISTING DEVELOPMENT PLAN



EXISTING DEVELOPMENT PLAN - ENLARGED





1:5,000

Aerial Map

Printed Date: 11/2/2022

