#### **CITY PLAN COMMISSION**

THURSDAY, MARCH 23, 2023

FILE NUMBER: S223-084 CHIEF PLANNER: Mohammad H. Bordbar

**LOCATION:** Blanco Drive at Witt Road, southeast corner

**DATE FILED:** February 22, 2023 **ZONING:** PD 761

PD LINK: https://dallascityhall.com/departments/city-attorney/Articles/PDF/Article%20761.pdf

CITY COUNCIL DISTRICT: 8 SIZE OF REQUEST: 11.55-acres MAPSCO: 76R

**APPLICANT/OWNER:** Wintergreen Logistics Owner, LP

**REQUEST:** An application to create one 11.55-acre lot from a tract of land in City Block 8321 on property located on Blanco Drive at Witt Road, southeast corner.

#### SUBDIVISION HISTORY:

1. S178-089 was a request south of the present request to replat a 96.3-acre tract of land containing part of Lot 1 in City Block B/8313; part of Lot 1 in City Block A/8314, parts of City Blocks 3813, 8320, 8322, and a portion of Blanco Drive to be abandoned to create one 5.748-acre lot, one 28.725-acre lot, one 52.172-acre lot; and 9.220 acres of right-of-way from property located on Logistics Drive, east of Bonnie View Road. The request was approved February 15, 2018 and recorded August 4, 2020.

**STAFF RECOMMENDATION:** The request complies with the requirements of PD 761; therefore, staff recommends approval of the request subject to compliance with the following conditions:

### **General Conditions:**

- 1. The final plat must conform to all requirements of the Dallas Development Code, Texas Local Government Code, Texas Land Surveying Practices Act and the General Rules and Regulations of the Texas Board of Land Surveying.
- 2. Department of Development Services, Engineering Division must verify that the plat conforms with the water, wastewater, and easement requirements under the provisions of Chapter 49 of the Dallas City Code.
- 3. Compliance with all plans, contracts, ordinances, and requirements of the City of Dallas. Section 51A-8.102(a), (b), (c), and (d)
- 4. The number and location of fire hydrants must comply with the Dallas Fire Code.
- 5. Any new or existing structure may not extend across new property lines. Section 51A-8.503(e)
- 6. On the final plat, all easement abandonments, and ROW abandonments must be by separate instrument with the recording information shown on the face of the plat. A release from the Real Estate Division is required prior to the plat being submitted to the Chairman for signature.

- 7. On the final plat, include two boundary corners tagged with these coordinates: "Texas State Plane Coordinate System, North Central Zone, North American Datum of 1983 on Grid Coordinate values, No Scale and no Projection."
- 8. On the final plat, monument all set corners per the Monumentation Ordinance. Prior to submittal of the final plat for the Chairman's signature. The monuments must be verified by the Chief City Surveyors Office in the Public Works Department. Section 51A-8.617
- 9. Provide ALL supporting documentation (i.e., deeds, plats, ordinances, easements...etc.) with a completed Final Plat Checklist to the Survey Plat Review Group (**SPRG**) with the Final Plat Submittal <u>after</u> City Plan Commission Approval.
- 10. Prior to the final plat, submit a tree survey to the Arborist. A release from the arborist is required prior to an early release request or the recordation of the plat, whichever occurs first.
- 11. The number of lots permitted by this plat is one.

## **Paving & Drainage Conditions:**

- 12. Submit a full set of Civil Engineering Plans (drainage, paving, street signage/marking/lighting) prepared per City Standards by a licensed (TX) Professional Engineer to Engineering Division in Room 200, Oak Cliff Municipal Center (i.e., 311T/DP). Additions and alterations to the public infrastructure require approval and may require private development contracts with bonds.51A-8.102 (c); 8.601(b)(4),(5),(6),(7),(8),(9)
- 13. Detention may be required if the capacity of available outfall is not adequate to carry the developed runoff. Section 51A-8.611(c).
- 14. Place a note on the final plat stating "Lot-to-Lot drainage will not be allowed without proper City of Dallas Engineering Division approval" 51A 8.611(e)

#### **Right-of way Requirements Conditions:**

- 15. On the final plat, dedicate 30 feet of right-of-way (via fee simple) from the established center line of Blanco Drive. Section 51A 8.602(c)
- 16. On the final plat, dedicate 30 feet of right-of-way (via fee simple) from the established center line of Witt Road. Section 51A 8.602(c)
- 17. On the final plat, dedicate a minimum 20-foot by 20-foot corner clip (via fee simple or street easement) at the intersection of Wintergreen Road & Blanco Drive. Section 51A 8.602(d)(1)
- 18. Construct one-half of the Blanco Drive thoroughfare requirements along the entire length of the proposed plat per the City of Dallas standard. 51A 8.604(b)(3)
- 19. Provide approval from the City of Lancaster for any work within their jurisdiction.
- 20. Must coordinate with Transportation Department for any traffic signal requirements that are deemed necessary for improving pedestrian accessibility

- and safety related to site development (Contact Srinivasa Veeramallu with Traffic Signals). 51A-8.606, 51A-8.608
- 21. Comply with PD 761 City Code- per PD

# **Survey (SPRG) Conditions:**

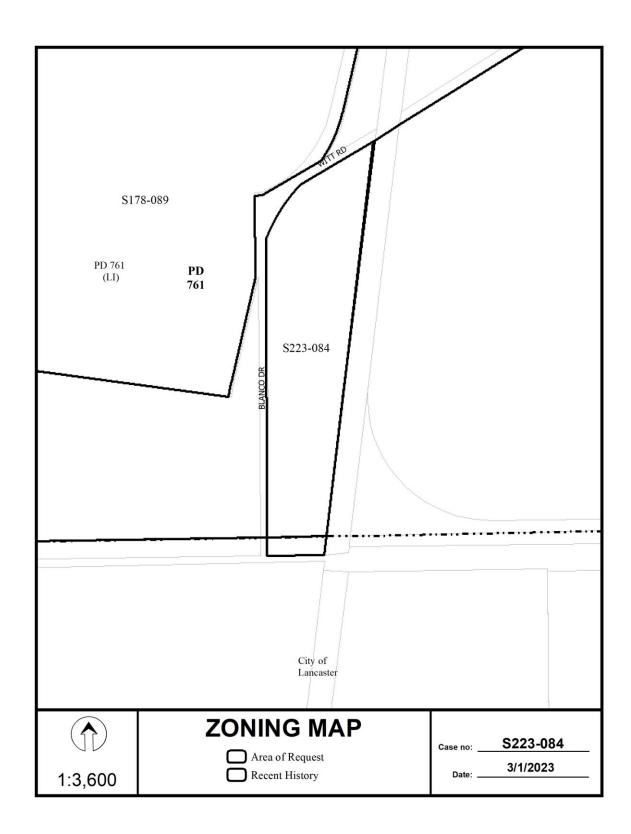
- 22. Prior to final plat, submit a completed final plat checklist and all supporting documents.
- 23. On the final plat, show how all adjoining right-of-way was created. Section 51A-8.403(a)(1)(A)(xxii).
- 24. On the final plat, show distances/width across all adjoining right-of-way. Platting Guidelines.
- 25. On the final plat, show recording information on all existing easements within 150 feet of the property.
- 26. On the final plat, show all additions or tracts of land within 150 feet of the property with recording information. Platting Guidelines.


# **Dallas Water Utilities Conditions:**

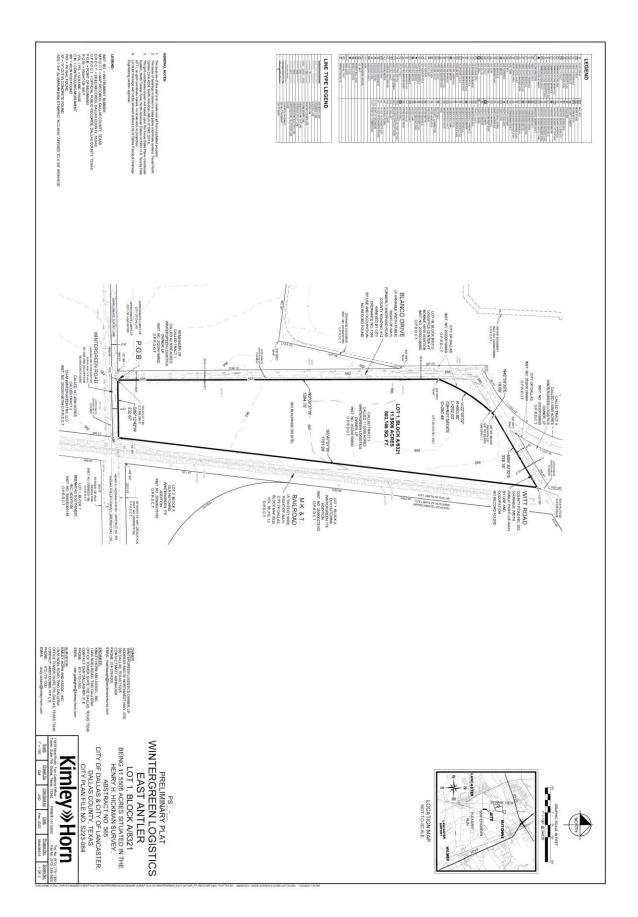
- 27. Engineer must furnish plans for water and sanitary sewer. Developer must furnish a contract for water and sanitary sewer. Sections 49-60(g)(1) and (2) and 49-62(b), (c), and (f).
- 28. Additional design information is required for assessment. Site plan must be submitted showing proposed development, building finished floor elevation, development, existing mains including downstream manhole, and proposed water and wastewater service locations. Submit water/wastewater engineering plans to 320 E. Jefferson Blvd., Room 200, Attention: Water and Wastewater Engineering.
- 29. Wastewater main improvements are required by Private Development Contract. Submit water/wastewater engineering plans to 320 E. Jefferson Blvd., Room 200, Attention: Water and Wastewater Engineering.

### Real Estate / Arborist / Street Name / GIS, Lot & Block Conditions:

30. On the final plat, identify the property as Lot 1 in City Block A/8321. Ordinance 1A, Page 131 pages 131-148, Section 2 (passed August 13, 1872).







SUBJECT   SUBJ	OWNERS  WINDOWS AND RESERVATIONS OF THE TABLE OF THE TABL	
PRELIMINARY PLAT WINTERGREEN LOGISTICS EAST ANTLER LOT 1, BLOCK A/8321 BEING 11.5506 ACRES SITUATED IN THE HENRY 1. HICKMAN SURVEY. ABSTRACT NO. 565 CITY OF DALLAS COUNTY, TEXAS OLLAS COUNTY, TEXAS CITY PLAN FILE NO. 5223-064	ESFORD MI, the underspeed, a blassy Packing and by the was discount and blass, on the dust presented that deblassy, the temperature over respected presents of the temperature of the presents and the second translation of the temperature of temp	
	Inter-brough Partner STAT OF	
	Weeke and hooks of Dellar, Train, Tris. — Gry d	Signatus Coss Manu 6 17 to
Notary Problem and for the State of Focus	There are no assements to the City of Lancaster proposed on this Plut Lancaster will not be responsible for maintenance of any essements.	ATTEST
CONCENTRACE FOR AND SEAL OF CENTES THE RM	Leaf place and the standard contraction of the standard co	Chaeman, Plemming and Zoneg Commission Date Allest.
Cognit or exacts.  ### The second of the control of the second of the second of the control of t	That WINTERGREEN LOGISTICS OWNER, LP, do hereby brid themselves and their heim, assigness and successors of the this plat designating the successors discreted property as WINTERGREEN LOGISTICS EAST ANTIER, an addition to the City of discousier, and do hearthy declares to the public use forware the settles, disky, and disprict way beaments forom thereon, and do thesity reserves	CITY CERTIFICATION FOR THE CITY OF LANCASTER Approval:
STATE OF TEXAS 5	OWNER'S DEDICATION FOR THE CITY OF LANCASTER NOW THEREFORE, KNOW ALL MEN BY THESE PRESENTS:	Director of Development Services Date
Transfers	Month Adults on the State of	The Dispetor of Development Services of the CDy of Librarians' Treas, harmly confide indic to the best of their throughput or best, this subdispect of potentiary is an elegation of the Subdispect Regulation. It or may have been immediately modified, as allowed by the Francis and Zumby Commission as is wish the approval in regulator.
I Justy Charle. Trapparation for femantal Last Storage (Storage Special Stress, all the side is to accompanion of the second secondary for the secondary for	sonally appeared. Met Ashbaugh, known to radd to me that he executed the same on behalien therein expressed.	
SOURY Fold-or and to the State of Foods SURFECTION SET THE WITE OR AND CITY OF AMERICAN SURFECTION SET THE WITE OR AND CITY OF AMERICAN SURFECTION SET THE WITE OR AND CITY OF AMERICAN SURFECTION SET THE WITE OR AND CITY OF AMERICAN SURFECTION SET THE WITE OF THE SURFECTION SET THE SU	Nove Man Anthony): This Propriet	THERES with the said costs updated way that of Willesgreen Fload. South 80°1742" Wask a distance of 22,52° feet to the POINT OF BEOMETR and containing 1 (250) among mits like square and of local.
As province also were included by the Proposity present per personal proper to an individual and washing the proper began expressed and seal and washing and and seal and seal and	This pile approved selegate that glaiming enhances, which are pallations, and researches of the Chip (Citable WITTERS), the year of the Chip (Citable WITTERS), the year of the Chip (Citable WITTERS) and the Chip (Cita	THE CONTROL OF THE ADMINISTRATION OF THE CONTROL OF THE CONTROL OF THE ADMINISTRATION OF THE CONTROL OF THE CON
SUPPLY CONTROL S  SECURITY OF MALAS. S  S  S  S  S  S  S  S  S  S  S  S  S	When man not extremel exements that also include actions are of variety space for consistons and machinerator of the systems. Additional exement are as is not conveyed for variations and maintains of matrices, chancula, for hybrites, water services and seatmental are received from the same to the cub or powered thes, and description of such additional exements because previous that destimental or the cubors are activities.	Aung sail monkeyper one in the right, an int distance of 20.00 had to a point for come them which a SPF stor not found beam South 470 What 1.1 No. 1. And 1.00 had to a point for come from which a SPF too not found beam South 4700 Phate. 0.0 No. 1. 1700 Ph. Dauk. a distance of 1.000 had to a point for come from which a SPF too not found beam South 4700 Phate. 0.0 No. 1. 1700 Ph. Dauk. a distance of 1.000 had to a point for come from which a SPF too not found beam South 4700 Phate. 0.0
A PAREL MINAAPY  A MAN GRAM-MAN AND MAN AND MA	sections as the collection of	REQUESTION of the Mail found at the absencior of the more highly wait for the Managemen to the Conference and the Conference an
2. I Ada Chille. Magneties Printered Lock Storopy Street by 19 Size. From, After but this plan as street under a district state of the street	NOW INSTRUCTION, DOWN ALL MIT BY THEIR PRINCIPATE.  THAN WITH EXPENSION CONTROL OF THE PRINCIPATE AND	STATE OF TEACH.  SOUTH OF TEACH.  TO COMPATE OR DALLES 5  OWNERS AN INVESTIGATION CONTROL (1) we the southers of a 1 0,000 per borst bland blands in the short H Hollens School.  WASTER, A Windows Displace Control, (1) we the southers of a 1 0,000 per borst bland b
SUPPLYONS STATEMENT FOR THE CITY OF DALLAS	OWNER'S DEDICATION FOR THE CITY OF DALLAS:	OWNERS CERTIFICATE