### **CITY PLAN COMMISSION**

THURSDAY, MARCH 23, 2023

FILE NUMBER: S223-085 CHIEF PLANNER: Mohammad H. Bordbar

LOCATION: Bonnie View Road, north of Wintergreen Road

**DATE FILED:** February 23, 2023 **ZONING:** PD 761

PD LINK: https://dallascityhall.com/departments/city-attorney/Articles/PDF/Article%20761.pdf

CITY COUNCIL DISTRICT: 8 SIZE OF REQUEST: 16.8924-acres MAPSCO: 76R

APPLICANT/OWNER: Wintergreen Logistics Owner, LP

**REQUEST:** An application to create one 16.8924-acre lot from a tract of land in City Block 8322 on property located on Bonnie View Road, north of Wintergreen Road.

#### SUBDIVISION HISTORY:

- 1. S201-607 was a request southwest of the present request to create one 10.4567-acre lot and one 13.1762-acre lot from a 23.6329-acre tract of land in City Block 8322 and 8323 on property located on Bonnie View Road, north of Wintergreen Road. The request was approved on April 8, 2021 but has not been recorded.
- 2. S189-283 was a request north of the present request to replat a 58.2661-acre tract of land containing all of Lot 1 in City Block A/8313, and a tract of land in City Block 8313 to create one lot on property located on Bonnie View Road, south of Telephone Road. The request was approved on September 5, 2019 and recorded June 22, 2022.
- 3. S189-199 was a request west of the present request to create one 9.9577-acre lot from a tract of land containing part of City Blocks 8322 and 8323 on property located on Bonnie View Road at Logistics Drive, southeast corner. The request was approved on June 7, 2018 and recorded September 11, 2019.
- 4. S178-198 was a request northeast of the present request to create one 31.1007-acre lot from a tract of land containing part of City Blocks 8313 and 8314 on property located on Logistics Drive at Bonnie View Road, west of Blanco Drive. The request was approved June 7, 2018 and recorded March 26, 2019.
- 5. S178-089 was a request east of the present request to replat a 96.3-acre tract of land containing part of Lot 1 in City Block B/8313; part of Lot 1 in City Block A/8314, parts of City Blocks 3813, 8320, 8322, and a portion of Blanco Drive to be abandoned to create one 5.748-acre lot, one 28.725-acre lot, one 52.172-acre lot; and 9.220 acres of right-of-way from property located on Logistics Drive, east of Bonnie View Road. The request was approved February 15, 2018 and recorded August 4, 2020.

**STAFF RECOMMENDATION:** The request complies with the requirements of PD 761; therefore, staff recommends approval of the request subject to compliance with the following conditions:

# **General Conditions:**

- 1. The final plat must conform to all requirements of the Dallas Development Code, Texas Local Government Code, Texas Land Surveying Practices Act and the General Rules and Regulations of the Texas Board of Land Surveying.
- 2. Department of Development Services, Engineering Division must verify that the plat conforms with the water, wastewater, and easement requirements under the provisions of Chapter 49 of the Dallas City Code.
- 3. Compliance with all plans, contracts, ordinances, and requirements of the City of Dallas. Section 51A-8.102(a), (b), (c), and (d)
- 4. The number and location of fire hydrants must comply with the Dallas Fire Code.
- 5. Any new or existing structure may not extend across new property lines. Section 51A-8.503(e)
- 6. On the final plat, all easement abandonments, and ROW abandonments must be by separate instrument with the recording information shown on the face of the plat. A release from the Real Estate Division is required prior to the plat being submitted to the Chairman for signature.
- 7. On the final plat, include two boundary corners tagged with these coordinates: "Texas State Plane Coordinate System, North Central Zone, North American Datum of 1983 on Grid Coordinate values, No Scale and no Projection."
- 8. On the final plat, monument all set corners per the Monumentation Ordinance. Prior to submittal of the final plat for the Chairman's signature. The monuments must be verified by the Chief City Surveyors Office in the Public Works Department. Section 51A-8.617
- 9. Provide ALL supporting documentation (i.e., deeds, plats, ordinances, easements...etc.) with a completed Final Plat Checklist to the Survey Plat Review Group (**SPRG**) with the Final Plat Submittal <u>after</u> City Plan Commission Approval.
- 10. Prior to the final plat, submit a tree survey to the Arborist. A release from the arborist is required prior to an early release request or the recordation of the plat, whichever occurs first.
- 11. The number of lots permitted by this plat is one.

# **Paving & Drainage Conditions:**

- 12. Submit a full set of Civil Engineering Plans (drainage, paving, street signage/marking/lighting) prepared per City Standards by a licensed (TX) Professional Engineer to Engineering Division in Room 200, Oak Cliff Municipal Center (i.e., 311T/DP). Additions and alterations to the public infrastructure require approval and may require private development contracts with bonds.51A-8.102 (c); 8.601(b)(4),(5),(6),(7),(8),(9)
- 13. Detention may be required if the capacity of available outfall is not adequate to carry the developed runoff. Section 51A-8.611(c).

14. Place a note on the final plat stating "Lot-to-Lot drainage will not be allowed without proper City of Dallas Engineering Division approval" 51A 8.611(e)

# **Right-of way Requirements Conditions:**

- 15. On the final plat, dedicate a minimum 10-foot by 10-foot corner clip (via Fee Simple or Street Easement) at the intersection of Bonnie View Road and Logistics Drive. Section 51A 8.602(d)(1)
- 16. Prior to final plat, a larger corner clip may be requested during engineering plan and traffic review to accommodate an adequate turning radius, or to maintain public/traffic appurtenances, within the area of the corner clip. Section 51A 8.602(d)(1), 51A 8.608(a)
- 17. Existing drainage conveyance within the property is required to be sized in compliance with Section 51A-8.611(a)(1) of the City of Dallas Code.
- 18. Comply with PD 761 City Code- per PD

### Survey (SPRG) Conditions:

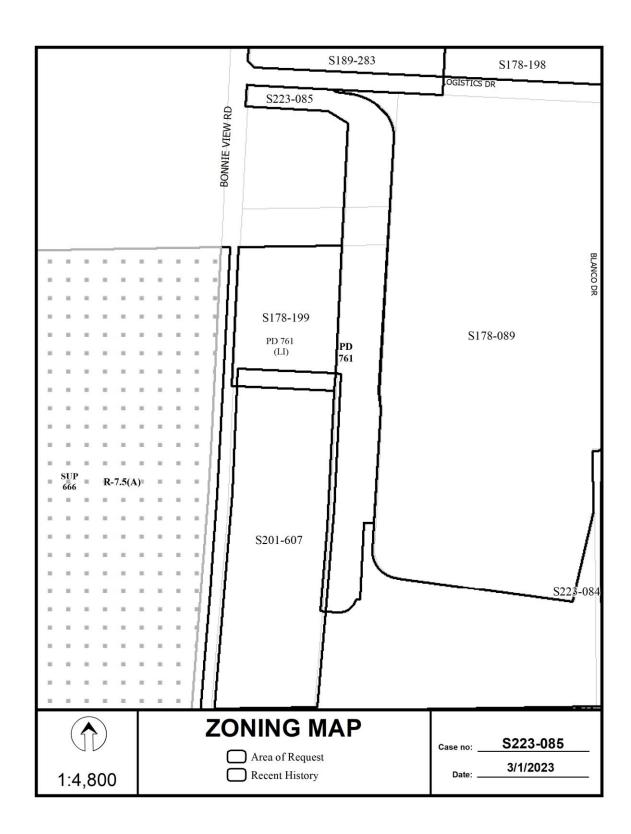
- 19. Prior to final plat, submit a completed final plat checklist and all supporting documents.
- 20. On the final plat, show recording information on all existing easements within 150 feet of the property.
- 21. On the final plat, show all additions or tracts of land within 150 feet of the property with recording information. Platting Guidelines.
- 22. On the final plat, show or list the prior plat on the map, in the legal description, and/or title block. Platting Guidelines.

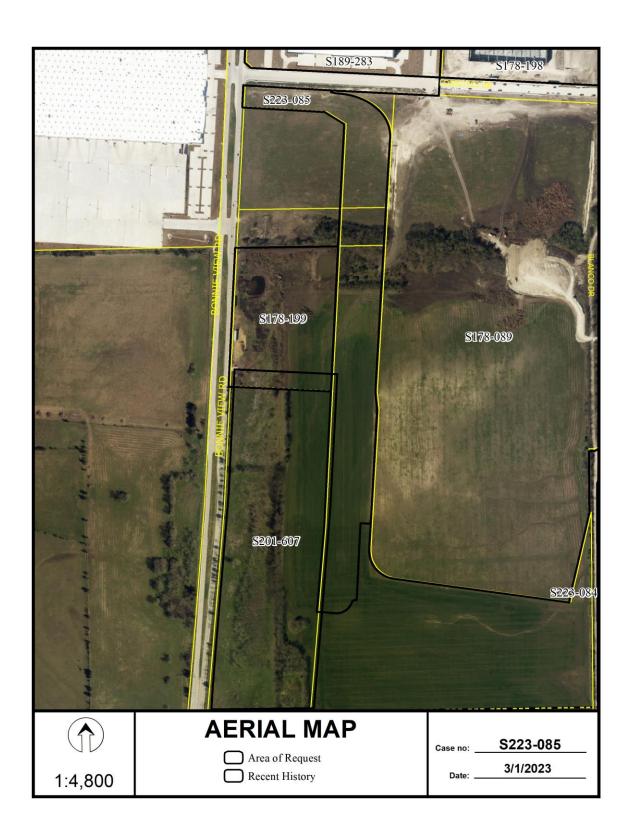
#### **Dallas Water Utilities Conditions:**

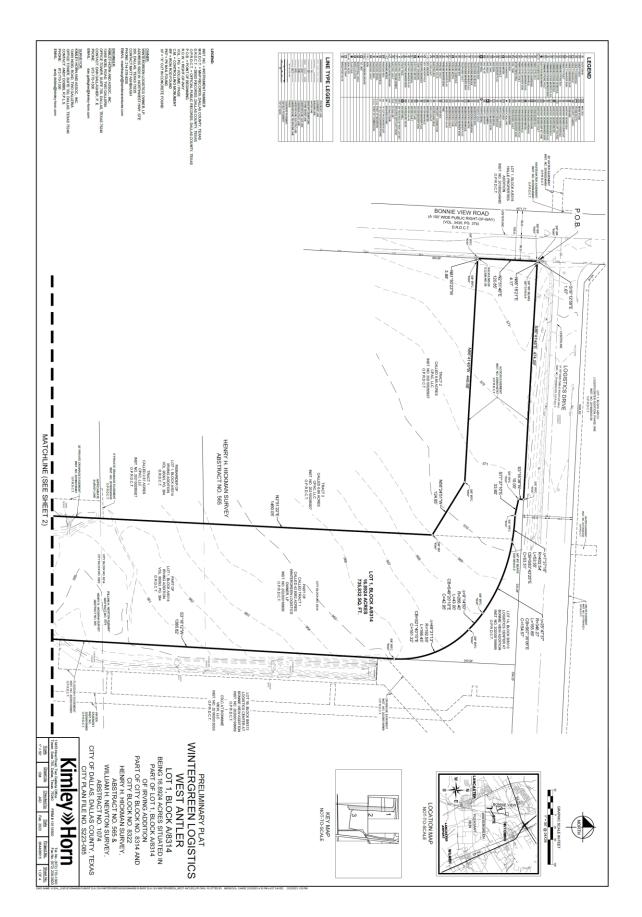
- 23. Engineer must furnish plans for water and sanitary sewer. Developer must furnish a contract for water and sanitary sewer. Sections 49-60(g)(1) and (2) and 49-62(b), (c), and (f).
- 24. Additional design information is required for assessment. Site plan must be submitted showing proposed development, building finished floor elevation, development, existing mains including downstream manhole, and proposed water and wastewater service locations. Submit water/wastewater engineering plans to 320 E. Jefferson Blvd., Room 200, Attention: Water and Wastewater Engineering.
- 25. Wastewater main improvements are required by Private Development Contract. Submit water/wastewater engineering plans to 320 E. Jefferson Blvd., Room 200, Attention: Water and Wastewater Engineering.

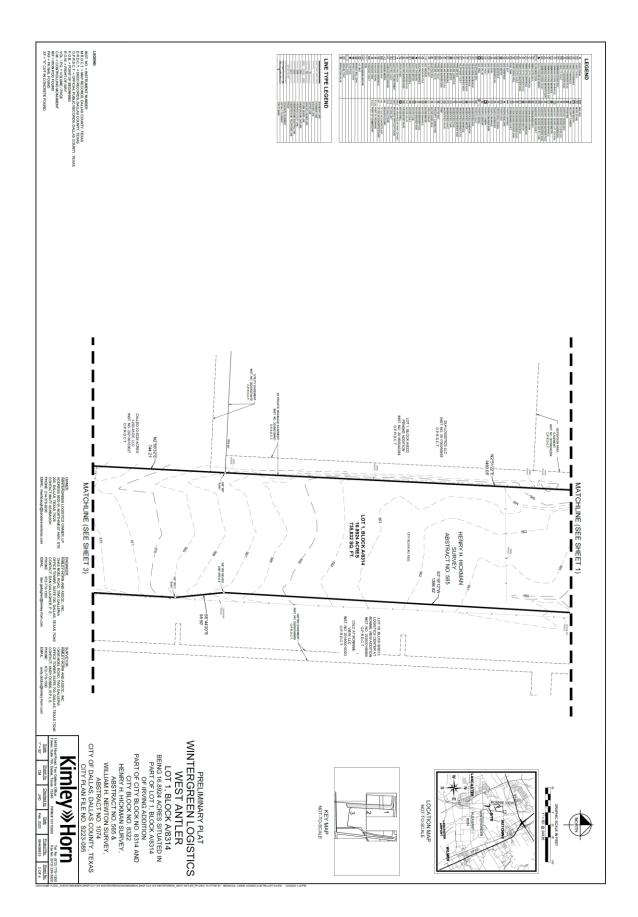
### Real Estate / Arborist / Street Name / GIS, Lot & Block Conditions:

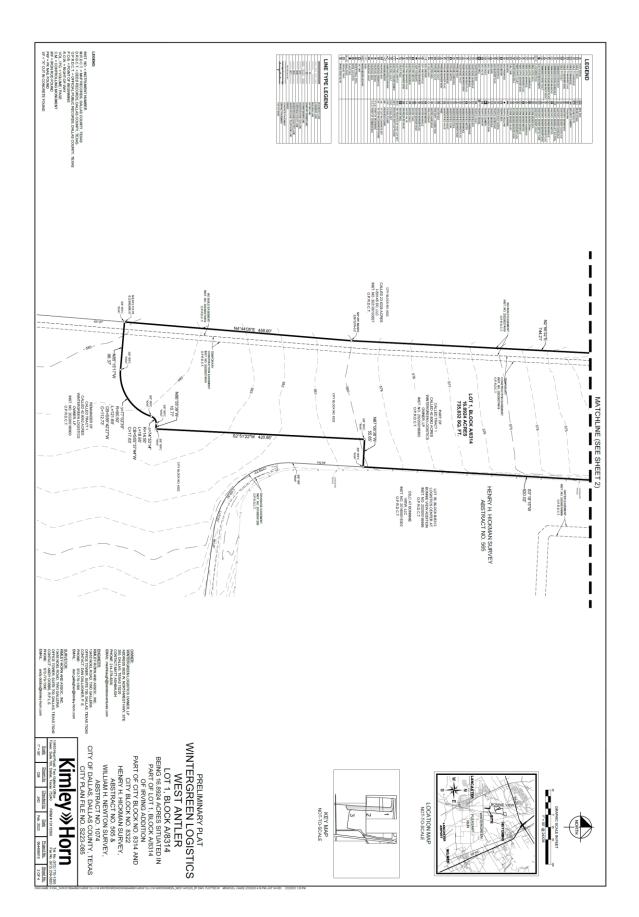
26. On the final plat, identify the property as Lot 1A in City Block A/8314. Ordinance 1A, Page 131 pages 131-148, Section 2 (passed August 13, 1872).











	North RESPECT What, a distance of Table Seek let is 60° below the med YSAVE also Security counts.  North SEC YEST What, a distance of 446 50° below 1-50° below the MEY WAY. also Security counts.  North SEC YEST What, a distance of 446 50° below 1-50° below the MEY WAY. Distanced for counter the seat Security with the Security Way.  North SEC YEST What, a distance of 250° below 1-50° below 1-50° WAY. Displaced for counter the seat Security Way.  THEREOF WHICH I WAS A SECURITY OF THE SECURITY WAY. THE SECURITY OF THE SECUR	Man BESSEY What, debraced \$10.75 who is \$0 firm only man of YeV, we devote the the hopping of some in the firm has the property of the propert	Another state that the property of the contractions of the first frame and the contract and provide property of the contract frame o	South Type Tiff Wast, a distance of 10.05 bet is a 36° revenue with val. Any build to comp;  South Type Tiff the distance of 10.05 bet is 36° revenue with val. Any popular to we have got a southwayer cover to be any popular to the second of 10.05 bet is 36° revenue with val. Any popular to we will be the second of 10.05 bet is 10° revenue with val. Any popular to we will be the second of 10.05 bet in 10° revenue with the second of 10.05 bet is 10° revenue with the second of 10.05 bet in 10° revenue with the second of 10.05 bet in 10° revenue with the second of 10.05 bet in 10° revenue with the second of 10.05 bet in 10° revenue with the second of 10.05 bet in 10° revenue with the second of 10° revenue with the 10° revenue with 10° revenue wi	COUNTY OF BALLAS. 1  WHERE ALL Rehards IN COUNTY AND THE RESIDENCE OF A STATE AND THE WHERE IN THE WHERE IN THE WHERE AND THE ALL REHARDS IN THE WHERE AND THE ALL REHARDS IN THE ALL RE	OMMERS CERTIFICATE
COMMENS  WITH THE PARTY AND ASSOC, NO.  WITH THE THE THE THE THE THE THE THE THE T				WITESIS my hard at	The control of the co	OWNERS OCIDICATION: NOW TREAST CONTROL AND IN THE ASSESSMENTS
HEN WILL WILL CITY OF D. CITY OF	WEST ANTLER LOT 1, BLOCK A/8314 BEING 16.8924 ACRES SITUATED IN PART OF LOT 1, BLOCK A/8314 OF IRVING ADDITION PART OF CITY BLOCK NO. 8314 AND CITY BLOCK NO. 8314 AND CITY BLOCK NO. 8314 AND	PRELIMINARY PLAT WINTERGREEN LOGISTICS	According in Security (International Adjusty) Triand Internation Shall May Mr. 411 (2020). In Dalling County, Trians and According in Security (International Engineer) Triand International Shall Sha	CORPLIANCE IN The exchanges a bittery fields in and of the set of county and date, or this date promoting appeared. A redy Codes for the programme are referred to the control of the set of the programme are referred to the control of the set of the programme are referred to the control of the set of the programme are referred to the control of the set of the programme are referred to the programme are referred to the programme and the programme are referred to the programme and the programme are referred to th	ident independent from contraction, contraction controlled to contractions, reclaims and an activation of the contraction of the contraction of the controlled controlled to controlled	SUMPRYORS STATEMENT: