CITY PLAN COMMISSION

THURSDAY, MARCH 23, 2023

FILE NUMBER: S223-096

CHIEF PLANNER: Mohammad H. Bordbar

LOCATION: Town North Drive at West Northwest Highway / State Highway Loop 12, northeast corner

DATE FILED: February 24, 2023

ZONING: R-7.5(A)

CITY COUNCIL DISTRICT: 9 SIZE OF REQUEST: 1.390-acres MAPSCO: 37A APPLICANT/OWNER: White Rock Fellowship

REQUEST: An application to create one 1.390-acre lot from a tract of land in City Block 5438 on property located on Town North Drive at West Northwest Highway / State Highway Loop 12, northeast corner.

SUBDIVISION HISTORY:

1. S223-097 is a request southeast of the present request to create one 1.175-acre lot from a tract of land in City Block 5439 on property located on Arboreal Drive at West Northwest Highway / State Highway Loop 12, northeast corner. The request is scheduled for public hearing on March 23, 2023.

STAFF RECOMMENDATION: Section 51A-8.503 states that "lots must conform in width, depth, and area to the pattern already established in the adjacent areas, having due regard to the character of the area, its particular suitability for development, and taking into consideration the natural topography of the ground, drainage, wastewater facilities, and the proposed layout of the streets."

It is a policy of the city that institutional uses generally require greater land area than traditional residential or non-residential lots and generally serve, and are compatible with the neighborhood; therefore, staff concludes that the request is in compliance with Section 51A-8.503 and with the requirements of R-7.5(A) Single Family District; therefore, staff recommends approval of the request subject to compliance with the following conditions:

General Conditions:

- 1. The final plat must conform to all requirements of the Dallas Development Code, Texas Local Government Code, Texas Land Surveying Practices Act and the General Rules and Regulations of the Texas Board of Land Surveying.
- 2. Department of Development Services, Engineering Division must verify that the plat conforms with the water, wastewater, and easement requirements under the provisions of Chapter 49 of the Dallas City Code.
- 3. Compliance with all plans, contracts, ordinances, and requirements of the City of Dallas. Section 51A-8.102(a), (b), (c), and (d)
- 4. The number and location of fire hydrants must comply with the Dallas Fire Code.
- 5. Any new or existing structure may not extend across new property lines. Section 51A-8.503(e)

- 6. On the final plat, all easement abandonments, and ROW abandonments must be by separate instrument with the recording information shown on the face of the plat. A release from the Real Estate Division is required prior to the plat being submitted to the Chairman for signature.
- 7. On the final plat, include two boundary corners tagged with these coordinates: "Texas State Plane Coordinate System, North Central Zone, North American Datum of 1983 on Grid Coordinate values, No Scale and no Projection."
- 8. On the final plat, monument all set corners per the Monumentation Ordinance. Prior to submittal of the final plat for the Chairman's signature. The monuments must be verified by the Chief City Surveyors Office in the Public Works Department. *Section 51A-8.617*
- Provide ALL supporting documentation (i.e., deeds, plats, ordinances, easements...etc.) with a completed Final Plat Checklist to the Survey Plat Review Group (SPRG) with the Final Plat Submittal <u>after</u> City Plan Commission Approval.
- 10. Prior to the final plat, submit a tree survey to the Arborist. A release from the arborist is required prior to an early release request or the recordation of the plat, whichever occurs first.
- 11. The number of lots permitted by this plat is one.

Paving & Drainage Conditions:

- 12. Submit a full set of Civil Engineering Plans (drainage, paving, street signage/marking/lighting) prepared per City Standards by a licensed (TX) Professional Engineer to Engineering Division in Room 200, Oak Cliff Municipal Center (i.e., 311T/DP). Additions and alterations to the public infrastructure require approval and may require private development contracts with bonds.51A-8.102 (c); 8.601(b)(4),(5),(6),(7),(8),(9)
- 13. Detention may be required if the capacity of available outfall is not adequate to carry the developed runoff. Section 51A-8.611(c).
- 14. Place a note on the final plat stating "Lot-to-Lot drainage will not be allowed without proper City of Dallas Engineering Division approval" 51A 8.611(e)

Right-of way Requirements Conditions:

- 15. On the final plat, dedicate 28 feet of right-of-way (via fee simple or street easement) from the established centerline of Arboreal Drive. Sections 51A-8.602(c), 51A-8.604(c) and 51A-8.611(c).
- 16. On the final plat, dedicate a minimum 10-foot by 10-foot corner clip (via fee simple or street easement) at the intersection of Northwest Highway / State Highway Loop 12 and Arboreal Drive. Section 51A 8.602(d)(1)
- 17. On the final plat, dedicate a minimum 10-foot by 10-foot corner clip (via fee simple or street easement) at the intersection of Northwest Highway / State Highway Loop 12 and Town North Drive. Section 51A 8.602(d)(1)

- 18. Prior to final plat, a larger corner clip may be requested during engineering plan and traffic review to accommodate an adequate turning radius, or to maintain public/traffic appurtenances, within the area of the corner clip. Section 51A 8.602(d)(1), 51A 8.608(a)
- 19. On the final plat, dedicate a 15-foot by 15-foot Alley Sight Easement at the intersection of Town North Drive & the alley. *Section 51A-8.602(e)*
- 20. On the final plat, add the note: "TxDOT approval may be required for any driveway modification or new access point(s)." No citation.
- 21. Must coordinate with Transportation Department for any traffic signal requirements that are deemed necessary for improving pedestrian accessibility and safety related to site development (Contact Srinivasa Veeramallu with Traffic Signals). *51A-8.606, 51A-8.608*

Survey (SPRG) Conditions:

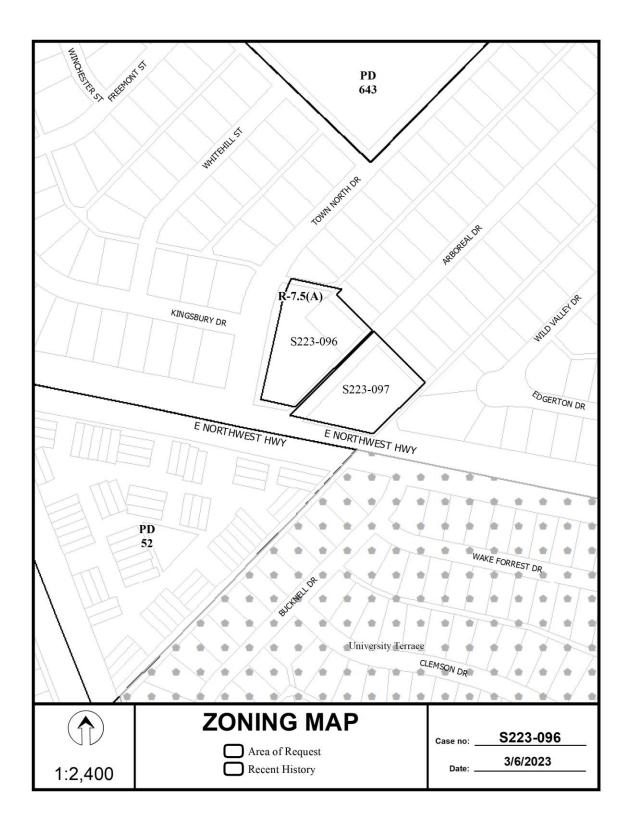
- 22. Prior to final plat, submit a completed final plat checklist and all supporting documents.
- 23. On the final plat, show recording information on all existing easements within 150 feet of the property.
- 24. On the final plat, show all additions or tracts of land within 150 feet of the property with recording information. Platting Guidelines.

Dallas Water Utilities Conditions:

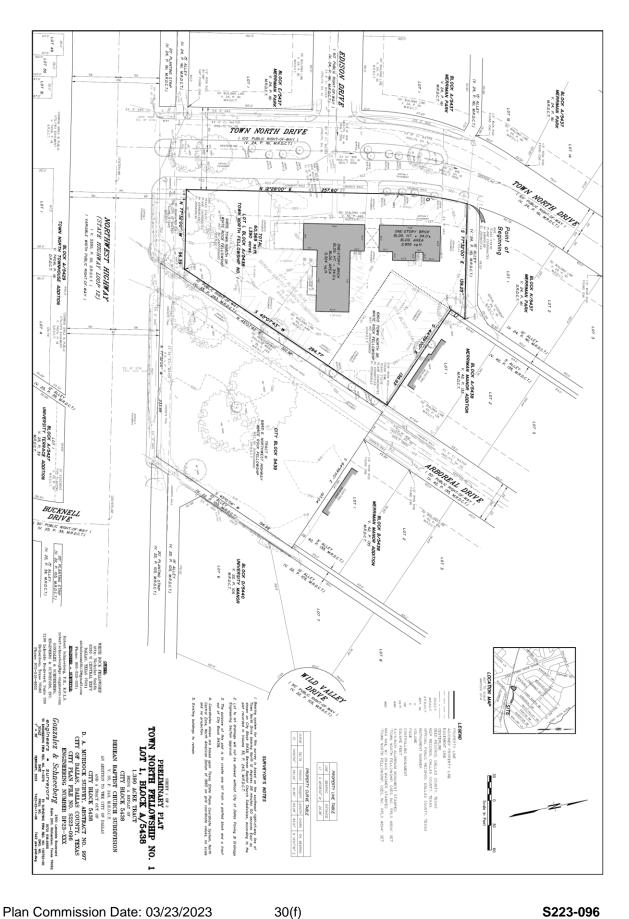
25. Additional design information is required for assessment. Site plan must be submitted showing proposed development, building finished floor elevation, development, existing mains – including downstream manhole, and proposed water and wastewater service locations. Submit water/wastewater engineering plans to 320 E. Jefferson Blvd., Room 200, Attention: Water and Wastewater Engineering.

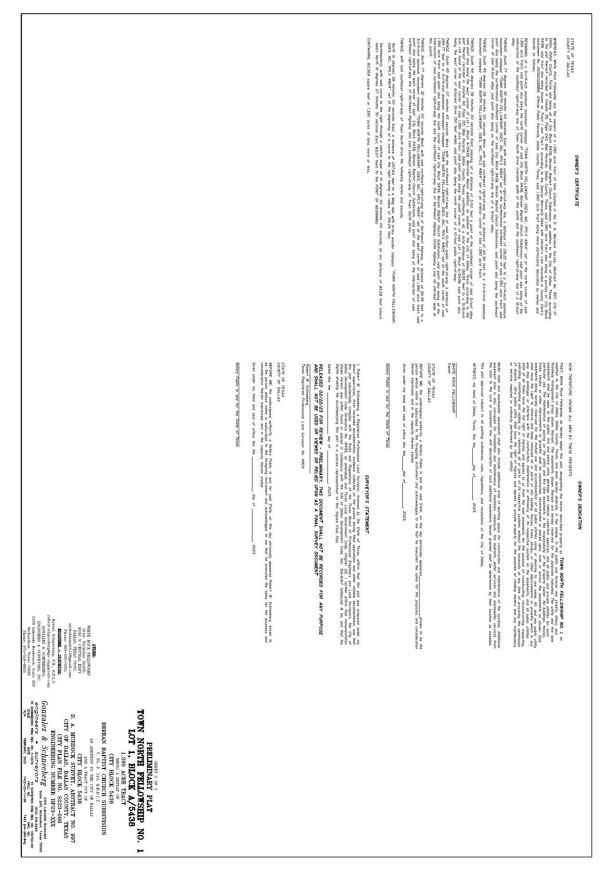
Real Estate / Arborist / Street Name / GIS, Lot & Block Conditions:

- 26. Prior to final plat, remove the fence from public right-of-way along the Northwest Highway / State Highway Loop 12.
- 27. On the final plat, change "Northwest Highway (State Highway Loop 12)" to "Northwest Highway / State Highway Loop 12". Section 51A-8.403(a)(1)(A)(xii)
- 28. On the final plat, identify the property as Lot 1 in City Block F/5438. Ordinance 1A, Page 131 pages 131-148, Section 2 (passed August 13, 1872).









City Plan Commission Date: 03/23/2023