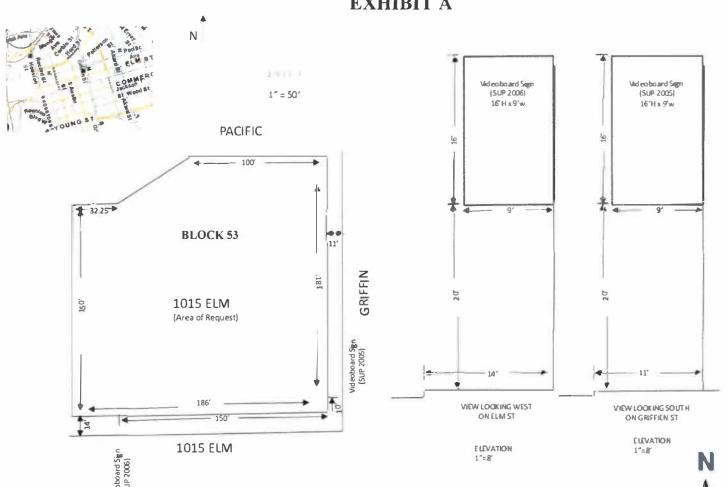
# **EXHIBIT A**



### LICENSE AGREEMENT

Part of Elm Street

Adjacent to City of Dollas Block 53 John Grigsby Survey, Abstract No. 495 City of Dallas, Dallas County, Texas

#### PROPERTY DESCRIPTION

BEINC a 0.001 acre (50 square foot) tract of land situated in the John Grigsby Survey, Abstract No. 495, City of Dallas, Dallas County, Texas, same being adjacent to City Block 53 and being part of Elm Street (an 80 foot public right-of-way) Original Town of Dallas patent recorded in Volume D, Page 214 Map Records, Dallas County, Texas and City of Dallas Ordinance Book 1—A, Page 131—146, same also being adjacent to the land conveyed to 10G Hotels Downtown Dallas LLC by deed recorded in Instrument No. 20070220513 Official Public Records, Dallas County, Texas (O.P.R.D.C.T.) and being more particularly described as follows:

COMMENCING at an existing building corner in the southeast line of Pacific Avenue (a variable width public right—of—way) Original Town of Dallas patent recorded in Volume D. Page 214 Map Records, Dallas County, Texas and City of Dallos Ordinance Book 1—A, Page 131—146, suid corner being the intersection of the northeast line of Poydras Street, abandoned by City of Dallas Ordinance No. 9404 and said southeast line of Pacific Avenue, said corner also being the northernmost northwest corner of said IOG Hotels Downtown Dallos tract;

THENCE North 76°00'00" East, along said southeast line of Pacific Avenue, o distance of 98.36 feet to the intersection with the southwest line of Griffin Street (a 92 foot public right of way) recorded in Volume 5512, Page 28; Volume 5514, Page 282 and Volume 5564, Page 27 Map Records, Dallas Courity, Texas;

THENCE South 14\*15'00" East, along said southwest line of Griffin Street, a distance of 180.00 feet to the northwest line of oforementioned Elm Street;

THENCE South 76°00'00" West, along said northwest line of Elm Street, a distance of 147.46 feet to an "x" cut in concrete set for corner and the POINT OF BEGINNING, said "x" being North 76°00'00" East a distance of 57.79 feet from the south corner of a tract of land conveyed to TOC Hotels Downtown Dallas LLC by deed recorded in Instrument No. 20150033/673 O.P.R.D.C.T., fram which an "x" cut in concrete found bears South 59'24'09" West a distance of 0.36 feet:

THENCE South 14°00'00" Fast, departing said northwest line and traveling over and across said tIm Street for a distance of 10.00 feet to an "x" cut in concrete set carner;

THENCE South 76°00'00" West a dislance of 5.00 feel to an "x" cut in concrete set corner;

THENCE North 14'00'00" West a distance of 10.00 feet to an "x" cut in concrete set corner in the aforementioned northwest line;

THENCE North 76°00'00" East, along said northwest line for a distance of 5.00 feel to the POINT OF BEGINNING and containing 0.001 acres, or 50 square feet of land, more or less

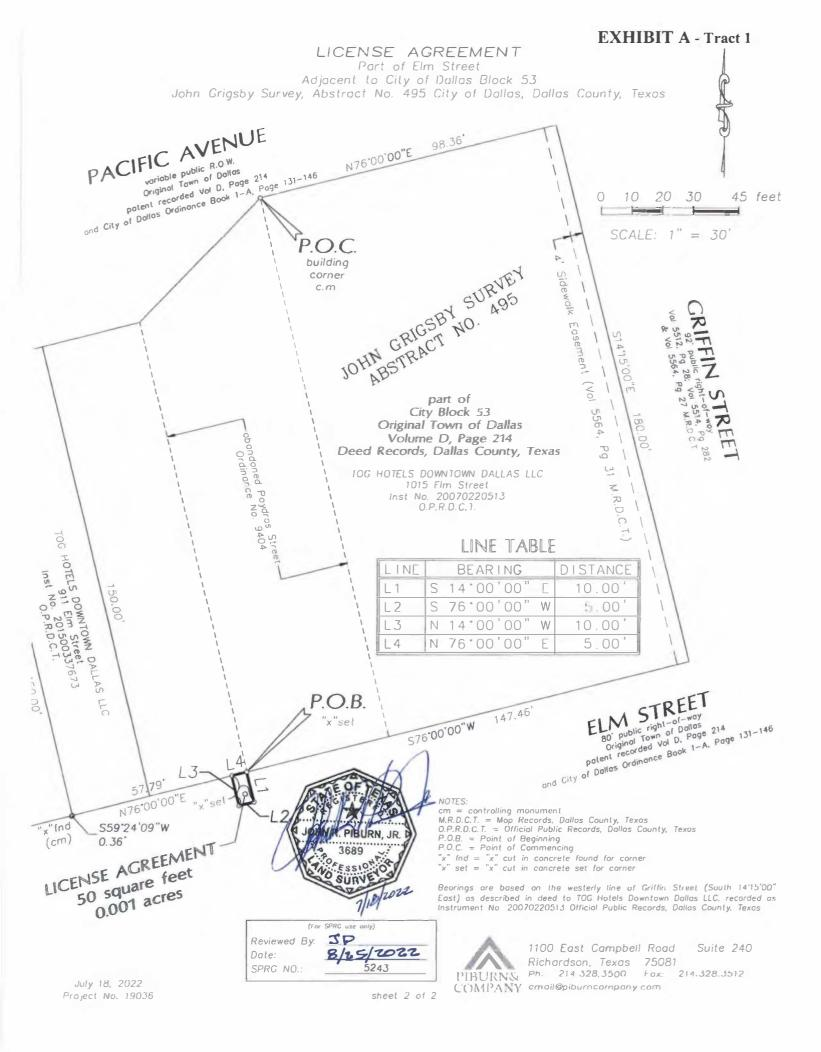


cm = controlling monument
M.R.D.C.T. = Map Records, Dollas County, Texas
O.P.R.D.C.T. = Official Public Records, Dollas County, Texas V.P.N.D.C.1. = United Public Records, bollos Col P.O.B. = Point of Beginning P.O.C. = Point of Commencing "x" Ind = "x" cut in concrete found for corner "x" set = "x" cut in concrete set for corner

Bearings are based on the westerly line of Griffin Street (South 14'15'00" East) as described in deed to TOG Hotels Downtown Dollas LLC, recorded as Instrument No. 20070220513 Official Public Records, Dollas County, Texas,

(for SPRG use only) Reviewed By: TP Date: SPRG NO .:

1100 East Campbell Road - Suite 240 Richardson, Texas 75081
PIRURNS Ph. 214.328.3500 Fax: 214 328.3512 COMPANY email@piburncompany.com



## LICENSE AGREEMENT

Part of Griffin Street

Adjacent to City of Dallas Block 53 John Griasby Survey, Abstract No. 495 City of Dallas, Dallas County, Texas

#### PROPERTY DESCRIPTION

BEING a 0.001 acre (50 square foot) tract of land situated in the John Grigsby Survey, Abstract No. 495, City of Dallas, Dallas County, Texas, same being adjacent to City Block 53 and being part of Griffin Street (a 92 foot public right-of-way) recorded in Volume 5512, Page 28, Volume 5514, Page 282 & Volume 5564, Page 27 Deed Records, Dallos County, Texas, same also being adjacent to the land conveyed to FOG Hotels Downtown Dallas LLC by deed recorded in Instrument No. 20070220513 Officiol Public Records, Dallas County, Texas (O.P.R.D.C.T.) and being more particularly described as follows:

COMMENCING at an existing building corner in the southeast line of Pacific Avenue (a variable width public right-of-way) Original Town of Dallas patent recorded in Volume D. Page 214 Map Records, Dallas County, Texas and City of Dallas Ordinance Book 1-A, Page 131-146, said corner being the intersection of the northeast line of Poydras Street, abandaned by City of Dallas Ordinance No. 9404 and said southeast line of Pacific Avenue, said corner also being the northernmost northwest corner of said IOG Hotels Downtown Dallas tract;

THENCE North 76"00"00" East, along said southeast line of Pacific Avenue, a distance of 98.36 feet to the intersection with the southwest line of Griffin Street (a 92 foot public right of way) recorded in Volume 5512, Page 28; Volume 5514, Page 282 and Volume 5564, Page 27 Map Records, Dallas County, Texas;

THENCE South 14"15"00" East, along said southwest line of Griffin Street, a distance of 167.54 feet to on "x" cut in concrete set for corner and the POINT OF BEGINNING, said "x" being North 76°00'00" East a distance of 205.26 feet and North 14°15'00" West a distance of 12.46 feet from the south corner of a tract of land conveyed to TOG Hotels Downtawn Dallas IIC by deed recorded in Instrument No. 201500337673 O.P.R.D.C.T., from which an "x" cut in concrete found bears South 59°24'09" West a distance of 0.36 feet;

THENCE North 75'45'00" East, departing said southwest line of Griffin Street and traveling over and across said Griffin Street, for a distance of 10.00 feet to an "x" cut in concrete set corner;

THENCE South 14"15"00" East a distance of 5.00 feet to an "x" cut in concrete set corner;

THENCE South 75°45'00" West a distance of 10.00 feet to an "x" cut in concrete set corner;

THENCE North 14"15"00" West, along said southwest line, for a distance of 5.00 feet to the POINT OF BEGINNING and containing 0.001 acres, or 50 square feet of land, more or less.



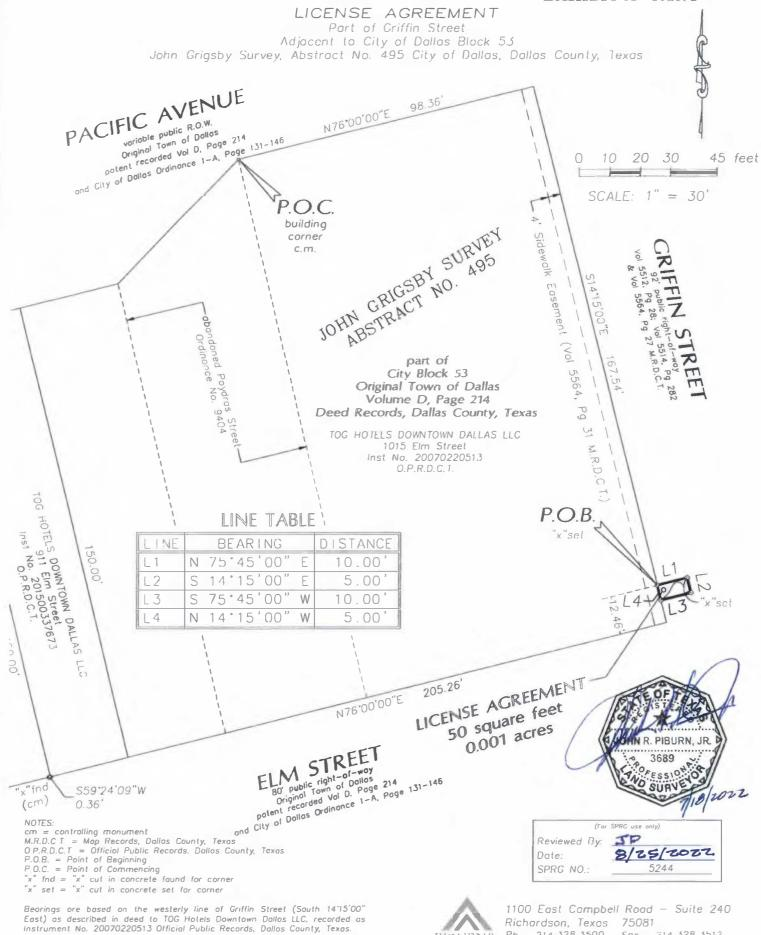
NOTES: cm = controlling monument M.R.D.C.T = Mop Records, Dallas County, Texas O.P.R.D.C T = Official Public Records, Dallas County, Texas P.O.B. = Point of Beginning "x" find = "x" cut in concrete found for corner
"x" set = "x" cut in concrete set for corner

Bearings are based on the westerly line of Griffin Street (South 14'15'00" East) as described in deed to TOG Hotels Downtown Dallas I.C. recorded as Instrument No. 20070220513 Official Public Records, Dallas County, Texas.

(For SPRG use only) Reviewed By: 125/2022 Date: SPRG NO.



1100 East Campbell Road - Suite 240 Richardson, Texas /5081
PIBURNS Ph: 214.328.3500 Fax: 214.328.3512 (()MPANY email@piburncompany com



July 18, 2022 Project No. 19036

sheel 2 of 2

Richardson, Texas 75081 Ph. 214.328.3500 Fax. 214.328.3512 PIBURNS COMPANY cmail@piburncompany com

**EXHIBIT A - Tract 2**