CITY PLAN COMMISSION

THURSDAY, MAY 2, 2024

FILE NUMBER: S234-094 SENIOR PLANNER: Sharmila Shrestha

LOCATION: Pleasant Drive, northeast of C.F. Hawn Freeway/ US Highway No.175

DATE FILED: April 4, 2024 ZONING: IM

CITY COUNCIL DISTRICT: 5 SIZE OF REQUEST: 7.193-acres

APPLICANT/OWNER: Asber Trucking, LLC

REQUEST: An application to replat a 7.193-acre tract of land containing all of Lots 1 and 2 in City Block B/6357 and part of City Block 6357 to create one lot on property located on Pleasant Drive, northeast of C.F. Hawn Freeway/ US Highway No.175.

SUBDIVISION HISTORY:

1. S212-045 was a request northwest of the present request to create a 2.0336-acre lot from a tract of land in City Block 6361 on property located on CF Hawn Freeway/US Highway No. 175, west of Pleasant Drive. The request was approved on December 16, 2021, but has not been recorded.

STAFF RECOMMENDATION: The request complies with the requirements of the IM Industrial Manufacturing District; therefore, staff recommends approval of the request subject to compliance with the following conditions:

General Conditions:

- 1. The final plat must conform to all requirements of the Dallas Development Code, Texas Local Government Code, Texas Land Surveying Practices Act and the General Rules and Regulations of the Texas Board of Land Surveying.
- 2. Department of Development Services, Engineering Division must verify that the plat conforms with the water, wastewater, and easement requirements under the provisions of Chapter 49 of the Dallas City Code.
- 3. Compliance with all plans, contracts, ordinances, and requirements of the City of Dallas. Section 51A-8.102(a), (b), (c), and (d)
- 4. The number and location of fire hydrants must comply with the Dallas Fire Code.
- 5. Any new or existing structure may not extend across new property lines. Section 51A-8.503(e)
- 6. On the final plat, all easement abandonments, and ROW abandonments must be by separate instrument with the recording information shown on the face of the plat. A release from the Real Estate Division is required prior to the plat being submitted to the Chairman for signature.
- 7. On the final plat, include two boundary corners tagged with these coordinates: "Texas State Plane Coordinate System, North Central Zone, North American Datum of 1983 on Grid Coordinate values, No Scale and no Projection."

- 8. On the final plat, monument all set corners per the Monumentation Ordinance. Prior to submittal of the final plat for the Chairman's signature. The monuments must be verified by the Chief City Surveyors Office in the Public Works Department. Section 51A-8.617
- 9. Provide ALL supporting documentation (i.e. deeds, plats, ordinances, easements...etc) with a completed Final Plat Checklist to the Survey Plat Review Group (**SPRG**) with the Final Plat Submittal <u>after</u> City Plan Commission Approval.
- 10. Prior to the final plat, submit a tree survey to the Arborist. A release from the arborist is required prior to an early release request or the recordation of the plat, whichever occurs first.
- 11. The number of lots permitted by this plat is one.

Paving & Drainage Conditions:

- 12. Submit a full set of Civil Engineering Plans (drainage, paving, street signage/marking/lighting) prepared per City Standards by a licensed (TX) Professional Engineer to Engineering Division in Room 200, Oak Cliff Municipal Center (i.e. 311T/DP). Additions and alterations to the public infrastructure require approval and may require private development contracts with bonds.51A-8.102 (c); 8.601(b)(4),(5),(6),(7),(8),(9)
- 13. Detention may be required if the capacity of available outfall is not adequate to carry the developed runoff. Section 51A-8.611(c).
- 14. Place a note on the final plat stating "Lot-to-Lot drainage will not be allowed without proper City of Dallas Engineering Division approval" 51A 8.611(e)

Right of Way Requirements:

- 15. Existing drainage conveyance within the property is required to be sized in compliance with Section 51A-8.611(a)(1) of the City of Dallas Code.
- 16. Must coordinate with Dallas Water Utility-Floodplain regarding the existing Pruitt Branch within the property. Contact David Phan with Dallas Water Utility-Floodplain. Section 51A-8.611(a)(1)

Survey (SPRG) Conditions:

- 17. Prior to final plat, submit a completed final plat checklist and all supporting documents.
- 18. On the final plat, show recording information on all existing easements within 150 feet of the property.
- 19. On the final plat, show all additions or tracts of land within 150 feet of the property with recording information.

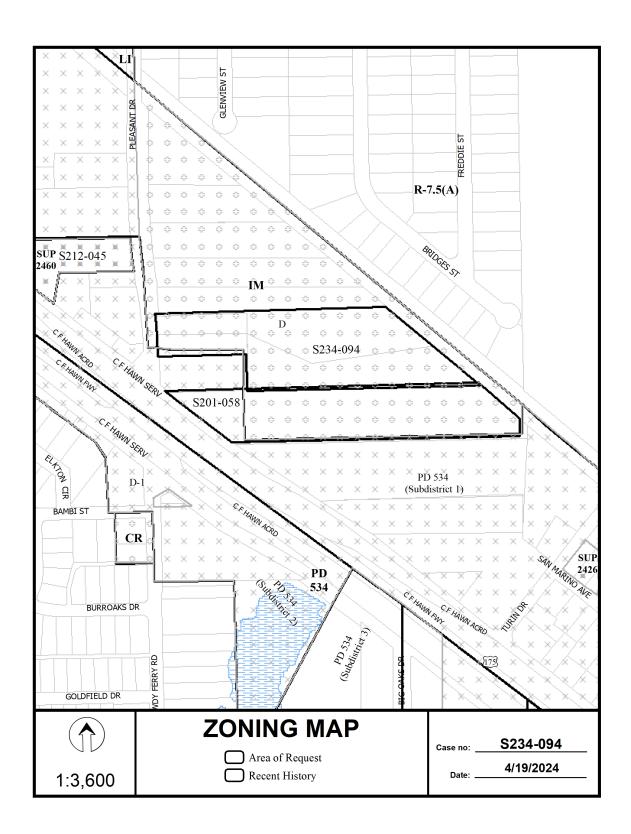
Dallas Water Utilities Conditions:

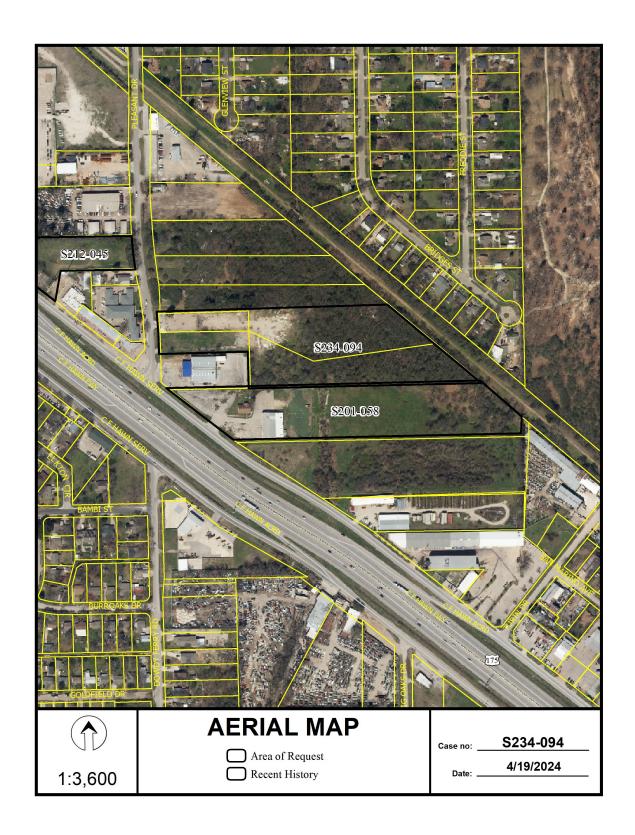
20. Additional design information is required for assessment. Site plan must be submitted showing proposed development, building finished floor elevation, development, existing mains – including downstream manhole, and proposed

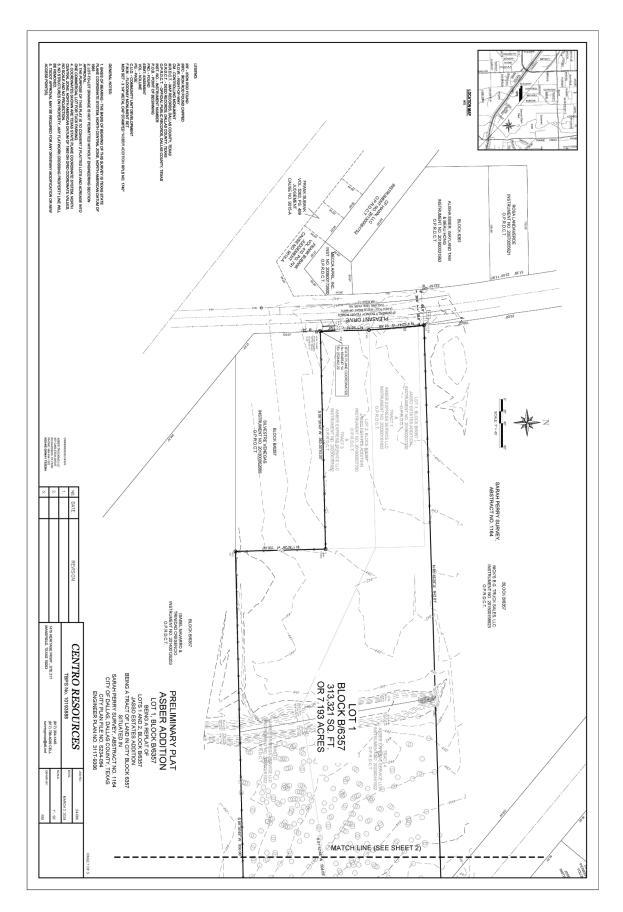
- water and wastewater service locations. Submit water/wastewater engineering plans to 320 E. Jefferson Blvd., Room 200, Attention: Water and Wastewater Engineering.
- 21. Water main improvements may be required by Private Development Contract. Submit water/wastewater Engineering Plans to 320 E. Jefferson Blvd., Room 200, Attention: Water and Wastewater Engineering.

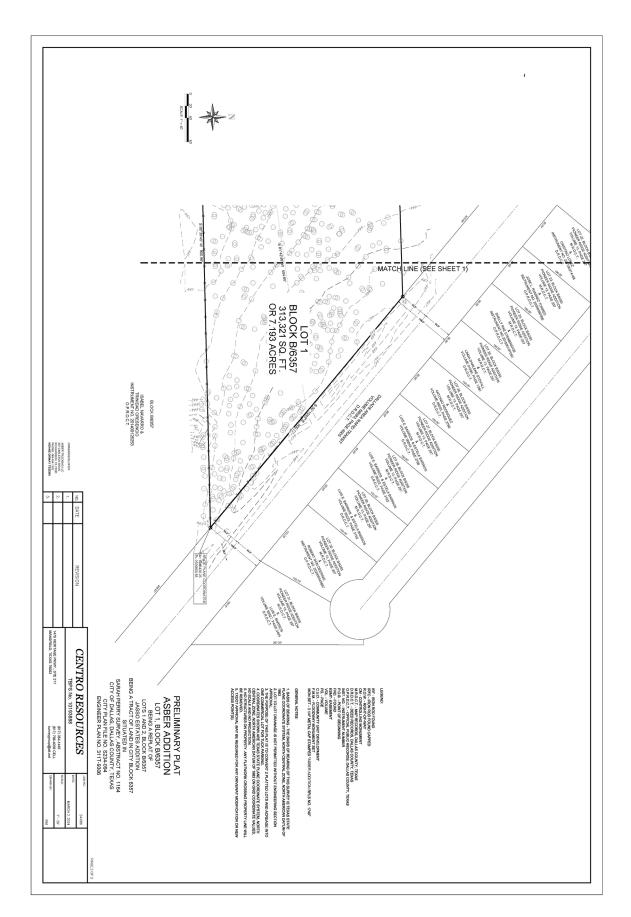
Street Name / GIS, Lot & Block Conditions:

- 22. On the final plat, add "C.F. Hawn Freeway/ U.S. Highway No. 175 (FKA Second Avenue FKA Kaufman Road)".
- 23. On the final plat, identify the property as Lot 1A in City Block B/6357.









RECT REMAIN COUNTY TEXAS RECT REMAIN COUNTY TEXAS ACALCY: AND RECORDING CALLAGORYTY, TEXAS ACALCY: AND RECTOR CALLAGORYTY, TEXAS ACALCY: ACACCY:	BEACH THE CONTINUES CORRECT OR AND RESIDUAL SHACE. THE CASE OF TH	This should fished out also be to be considered to when your whom the contented of covered or that control the control of covered or the covered	Biographic I. 1 (or devision) to be conclusioned by obtaining their integrated content of south 19 and 19 a	OWARS COSTFOATE STATE OF TEAMS COMPLETE CALLS COMPLETE CALL
Max DATE REVISION	Floodway Exement Statement (Within a Common Area) The entirity unitri courses, cover's creek deviced at In-Horizon (Exempt Press) and page (seed, 1271) which the limits of this addition, will imman as an unit of the substate that the press of the substate of the press of the substate	PRINTE NAME: Notice dimmy Feares PRINTE NAME: Notice dimmy Feares EXPLICE TO. A. C.	To constituting the parent external stronges credit shows the finding years and shows on the plant is bringly clinicated to the parents of the parents of the country of th	COMMETS DECLATION. THE HIGH PROJECT AND ALL MAIN BY THEM PRESENTS: THE HIGH PROJECT AND ALL MAIN BY THEM PRESENTS: THE HIGH PROJECT AND ALL MAIN BY THEM PROJECT AND ALL MAIN BY ALL MA
PRELIMINARY PLAT ASBER ADDITION LOT 1, BLOCK B6557 BENG A REPLAT OF LOTS 1, AND 2, BLOCK B6557 BENG A REPLAT OF LOTS 1, AND 2, BLOCK B6557 BENG A REPLAT OF LOTS 1, AND 2, BLOCK B657 BENG A REPLAT OF LASS DETATES ADDITION CONTRACT TO 1164 CITY OF DALLAS DALLAS COUNTY, TEXAS CITY PLAN PIE NO. 2317-2509 ENGINEER PLAN NO. 3117-52006 CENTRO RESOURCES TBPS No. 10192898 CENTRO RESOURCES TBPS No. 10192898 CENTRO RESOURCES TBPS No. 10192898 TB	C Trant mation, Consensation on attention fluids (seed consensation) - Statistic content (seed of the content	ones de alexemple. Ones de Part de Constante de Constant	REGILIMANAY, THIS DOCUMENT SHALL REGILIMANAY, THIS DOCUMENT SHALL REGILIMANAY, THIS DOCUMENT SHAPPOOSE AND REGILIMAN SHAPPOOSE AND AN EXPENDIO AR RELED WHO HAS A PAPIL ALL DAVET DOCUMENT REGILIMAN SHAPPOOSE AND AN EXPENDIO AR RELED OUTPH OF THIS AND AN EXPENDIO ARE SHAPPOOSE AND	SURVEY-ONES STATEMENT Lagar Temps, the physicists Production I and Sourcept I becaused by the State of Texts, affirm and the plat was proposed and may place supportions from moved abcommodation, not obtained and the proof and plate supportion for the many lateral supportions from the survey of the supportion of the majorities and the survey of the survey of the State Should and for the survey of the State Should and Productions of the "same Should and State