#### HONORABLE MAYOR & CITY COUNCIL WEDNESDAY, AUGUST 11, 2021

ACM: Dr. Eric A. Johnson

FILE NUMBER: Z201-230(LG) DATE FILED: April 12, 2021

**LOCATION:** South line of East R. L. Thornton Freeway and west of South

**Buckner Boulevard** 

**COUNCIL DISTRICT**: 7 **MAPSCO**: 48 F

SIZE OF REQUEST: ±22.573 acres CENSUS TRACT: 122.07

**REPRESENTATIVE:** Lauren Nuffer, PE, Kimley-Horn & Associates, Inc.

**APPLICANT:** Nick Goodner

**OWNER:** Walmart Real Estate Business Trust.

**REQUEST:** An application for the renewal of Specific Permit No. 2048 for

the sale of alcoholic beverages in conjunction with a general merchandise or food store 100,000 square feet or more on property zoned an RR-D-1 Regional Retail District with a D-1

Liquor Control Overlay.

**SUMMARY:** The purpose of the request is to continue the sale of alcoholic

beverages in conjunction with the existing general merchandise or food store onsite [Walmart Super Center].

**CPC RECOMMENDATION:** <u>Approval</u> for a four-year period, subject to conditions.

**STAFF RECOMMENDATION:** Approval for a four-year period, subject to conditions.

#### **BACKGROUND INFORMATION:**

- On September 25, 2013, the City Council approved Specific Use Permit No. 2048 for the sale of alcoholic beverages in conjunction with a general merchandise or food store 100,000 square feet or more for a two-year period. It was also approved by the City Council for a three-year period on September 22, 2015, and for another three-year period on September 26, 2018. This is the third renewal request.
- The site is developed with a one-story, 208,653 square foot general merchandise or food store [Walmart Super Center]. No changes are proposed to the existing site by this application.

**Zoning History:** There have been three zoning requests in the area within the last five vears.

1. Z178-264 On September 26, 2018, the City Council approved the renewal of Specific Use Permit No. 2048 for the sale of alcoholic beverages in conjunction with a general merchandise or food store greater than 100,000 square feet or more. [subject site]

2. Z167-139 On March 22, 2017, the City Council approved the renewal of Specific Use Permit No. 2142 for the sale of alcoholic beverages in conjunction with a general merchandise or food store greater than 100,000 square feet or more located on the north side of Samuell Boulevard, west of South Buckner Boulevard

3. Z167-271 On June 1, 2017, Specific Use Permit No.1975 was automatically renewed for the sale of alcoholic beverages in conjunction with a general merchandise or food store 3,500 square feet or less located on the northwest corner of Samuell Boulevard and S. Buckner Boulevard.

#### **Thoroughfares/Streets:**

Thoroughfare/Street	Туре	Existing/Proposed ROW
R. L. Thornton Freeway	Freeway	Variable lane width
Samuell Boulevard	Community Collector	80 ft.

#### Traffic:

The Engineering Division of the Sustainable Development and Construction Department has reviewed the request and determined that the proposed request will not have a negative impact on the surrounding street system.

#### **Surrounding Land Uses:**

	Zoning	Land Use
Site	RR-D-1, SUP No. 2048	General merchandise or food store
North	RR, SUP No. 1103	Drive-through restaurant, vehicle sales,
		pawn shop, motel,
South	R-7.5(A)	Single Family
East	RR-D-1 with SUP No.	Retail, restaurants and personal service
	2142	uses
West	RR-D-1	Bank, Retail, Fueling Station,
		Restaurant

#### **Comprehensive Plan:**

The <u>forwardDallas! Comprehensive Plan</u> was adopted by the City Council in June 2006. The <u>forwardDallas! Comprehensive Plan</u> outlines several goals and policies which can serve as a framework for assisting in evaluating the applicant's request.

The fowardDallas! Comprehensive Plan outlines several goals and policies to support the applicant's request:

#### **ECONOMIC ELEMENT**

#### GOAL 2.1 PROMOTE BALANCED GROWTH

Policy 2.1.3 Support efforts to grow retail and residential opportunities in the Southern Sector.

#### **URBAN DESIGN ELEMENT**

#### GOAL 5.3 ESTABLISHING WALK-TO CONVENIENCE

Policy 5.3.1 Encourage a balance of land uses within walking distance of each other.

#### **STAFF ANALYSIS:**

#### Land Use Compatibility:

The site is developed with an approximately 208,653-square foot general merchandise or food store, which is permitted by right in the RR Regional Retail District. The sale of alcoholic beverages on the property required a Specific Use Permit due to the D-1 Liquor

Z201-230(LG)

Control Overlay. The renewal of SUP No. 2048 will allow the continued sale of alcoholic beverages for off-premises consumption in conjunction with the existing discount store.

The request site is surrounded by a restaurant with drive-through service, vehicle display, sales and service and a motel to the north; retail to the east; single family residential to the south and a bank, retail and motor vehicle fueling station to the west.

The general provisions for a Specific Use Permit in Section 51A-4.219 of the Dallas Development Code specifically state: (1) The SUP provides a means for developing certain uses in a manner in which the specific use will be consistent with the character of the neighborhood; (2) Each SUP application must be evaluated as to its probable effect on the adjacent property and the community welfare and may be approved or denied as the findings indicate appropriate; (3) The City Council shall not grant an SUP for a use except upon a finding that the use will: (A) complement or be compatible with the surrounding uses and community facilities; (B) contribute to, enhance, or promote the welfare of the area of request and adjacent properties; (C) not be detrimental to the public health, safety, or general welfare; and (D) conform in all other respects to all applicable zoning regulations and standards. The regulations in this chapter have been established in accordance with a comprehensive plan for the purpose of promoting the health, safety, morals, and general welfare of the City.

Staff is in support of the request for a four-year period, as Staff does not foresee detrimental effect of this use on surrounding areas.

#### Landscaping:

Landscaping of any development will be in accordance with Article X, as amended. The request site will not trigger any landscaping because there is no increase in the total floor area.

#### Parking:

The Dallas Development Code requires off-street parking to be provided for a general merchandise or food store 100,000 square feet or greater at a ratio of one space for each 300 square feet of floor area.

The request site exceeds the required number of off-street parking spaces for the site. The 208,653 square foot development requires 696 spaces, and the existing site plan provides 837 spaces. The applicant does not propose amending its existing site plan.

#### **Crime Statistics:**

The Dallas Police Department provided crime statistics from June 2018 to the present. The information is provided on the subsequent pages. There was a total of 964 calls, 96 arrests, and 264 offenses in the past three years.

# Offenses:

Signal	Incident	Address	NIBRS_Crime
15A - ASSIST OFFICER W/AMB	THEFT OF PROP > OR EQUAL \$100 <\$750 (SHOPLIFT-NOT EMP) PC31.03(e2A)	7401 SAMUELL BLVD	SHOPLIFTING
09V - UUMV	UNAUTHORIZED USE OF MOTOR VEH - AUTOMOBILE	7401 SAMUELL BLVD	UUMV
13 - PROWLER	THEFT OF PROP > OR EQUAL \$100 <\$750 (SHOPLIFT-NOT EMP) PC31.03(e2A)	7401 SAMUELL BLVD	SHOPLIFTING
6X - MAJOR DIST (VIOLENCE)	ASSAULT -BODILY INJURY ONLY	7401 SAMUELL BLVD	SIMPLE ASSAULT
11V/01 - BURG MOTOR VEH	BMV	7401 SAMUELL BLVD	THEFT FROM MOTOR VEHICLE
58 - ROUTINE INVESTIGATION	UNAUTHORIZED USE OF MOTOR VEH - AUTOMOBILE	7401 SAMUELL BLVD	UUMV
PSE/11V - BURG MOTOR VEH	BMV	7401 SAMUELL BLVD	THEFT FROM MOTOR VEHICLE
PSE/11V - BURG MOTOR VEH	BMV	7401 SAMUELL BLVD	THEFT FROM MOTOR VEHICLE
40/01 - OTHER	THEFT OF PROP > OR EQUAL \$100 <\$750 (SHOPLIFT-NOT EMP) PC31.03(e2A)	7401 SAMUELL BLVD	SHOPLIFTING
PSE/09 - THEFT	THEFT OF PROP > OR EQUAL \$100 <\$750 (NOT SHOPLIFT) PC31.03(e2A)	7401 SAMUELL BLVD	ALL OTHER LARCENY
30 - PRISONER	POSS CONT SUB PEN GRP 1 > OR EQUAL 4G<200G	7401 SAMUELL BLVD	DRUG/ NARCOTIC VIOLATIONS
6X - MAJOR DIST (VIOLENCE)	ASSAULT -PUB SERV (PEACE OFFICER/JUDGE)	7401 SAMUELL BLVD	SIMPLE ASSAULT
17 - KIDNAPPING IN PROGRESS	ASSAULT -FAMILY VIOLENCE - BODILY INJURY ONLY	7401 SAMUELL BLVD	SIMPLE ASSAULT
40 - OTHER	UNAUTHORIZED USE OF MOTOR VEH - TRUCK OR BUS	7401 SAMUELL BLVD	UUMV
20 - ROBBERY	THEFT FROM PERSON	7401 SAMUELL BLVD	ALL OTHER LARCENY
11V - BURG MOTOR VEH	BMV	7401 SAMUELL BLVD	THEFT FROM MOTOR VEHICLE
09V-01 UUMV JUST OCRD	UNAUTHORIZED USE OF MOTOR VEH - TRUCK OR BUS	7401 SAMUELL BLVD	UUMV
PSE/11V - BURG MOTOR VEH	BMV	7401 SAMUELL BLVD	THEFT FROM MOTOR VEHICLE
PSE/11V - BURG MOTOR VEH	BMV	7401 SAMUELL BLVD	THEFT FROM MOTOR VEHICLE
PSE/11V - BURG MOTOR VEH	BMV	7401 SAMUELL BLVD	THEFT FROM MOTOR VEHICLE

Signal	Incident	Address	NIBRS_Crime
PSE/09 - THEFT	THEFT OF PROP (AUTO ACC) > OR EQUAL \$100 <\$750 (NOT EMP)PC31.03(e2A)	7401 SAMUELL BLVD	THEFT OF MOTOR VEHICLE PARTS OR ACCESSORIES
PSE/11V - BURG MOTOR VEH	BMV	7401 SAMUELL BLVD	THEFT FROM MOTOR VEHICLE
38 - MEET COMPLAINANT	UNAUTHORIZED USE OF MOTOR VEH - TRUCK OR BUS	7401 SAMUELL BLVD	UUMV
30/01 - ODO W/PRISONER	POSS CONT SUB PEN GRP 1 <1G	7401 SAMUELL BLVD	DRUG/ NARCOTIC VIOLATIONS
09 - THEFT	THEFT FROM PERSON	7401 SAMUELL BLVD	ALL OTHER LARCENY
PSE/11V - BURG MOTOR VEH	BMV	7401 SAMUELL BLVD	THEFT FROM MOTOR VEHICLE
11V - BURG MOTOR VEH	BMV	7401 SAMUELL BLVD	THEFT FROM MOTOR VEHICLE
09 - THEFT	THEFT OF PROP > OR EQUAL \$2,500 <\$30K (EMPLOYEE) PC31.03(e4A)	7401 SAMUELL BLVD	EMBEZZELMENT
58 - ROUTINE INVESTIGATION	THEFT OF PROP (AUTO ACC) <\$100 - (NOT EMP)	7401 SAMUELL BLVD	THEFT OF MOTOR VEHICLE PARTS OR ACCESSORIES
PSE/11V - BURG MOTOR VEH	BMV	7401 SAMUELL BLVD	THEFT FROM MOTOR VEHICLE
11V - BURG MOTOR VEH	CRIM MISCHIEF > OR EQUAL \$100 < \$750	7401 SAMUELL BLVD	DESTRUCTION/ DAMAGE/ VANDALISM OF PROPERTY
	BMV	7401 SAMUELL BLVD	THEFT FROM MOTOR VEHICLE
31 - CRIMINAL MISCHIEF	CRIM MISCHIEF >OR EQUAL \$750 < \$2,500	7401 SAMUELL BLVD	DESTRUCTION/ DAMAGE/ VANDALISM OF PROPERTY
PSE/09 - THEFT	THEFT OF PROP (ATT) > OR EQUAL \$100 <\$750 ENH (NOT EMP) PC31.03(f)	7401 SAMUELL BLVD	ALL OTHER LARCENY
09V-01 UUMV JUST OCRD	UNAUTHORIZED USE OF MOTOR VEH - TRUCK OR BUS	7401 SAMUELL BLVD	UUMV
09V-01 UUMV JUST OCRD	THEFT OF PROP > OR EQUAL \$100 <\$750 (NOT SHOPLIFT) PC31.03(e2A)	7401 SAMUELL BLVD	ALL OTHER LARCENY
PSE/11V - BURG MOTOR VEH	BMV	7401 SAMUELL BLVD	THEFT FROM MOTOR VEHICLE
PSE/09 - THEFT	THEFT OF PROP (AUTO ACC) > OR EQUAL \$2,500 <\$30K (NOT EMP) PC31.03(e4A)	7401 SAMUELL BLVD	THEFT OF MOTOR VEHICLE PARTS OR ACCESSORIES
PSE/11V - BURG MOTOR VEH	BMV	7401 SAMUELL BLVD	THEFT FROM MOTOR VEHICLE
11V - BURG MOTOR VEH	BMV	7401 SAMUELL BLVD	THEFT FROM MOTOR VEHICLE

Signal	Incident	Address	NIBRS_Crime
6X - MAJOR DIST (VIOLENCE)	THEFT OF PROP > OR EQUAL \$100 <\$750 (SHOPLIFT-NOT EMP) PC31.03(e2A)	7401 SAMUELL BLVD	SHOPLIFTING
09V-01 UUMV JUST OCRD	UNAUTHORIZED USE OF MOTOR VEH -(TEST DRIVE	7401 SAMUELL BLVD	FALSE PRETENSES/ SWINDLE/ CONFIDENCE GAME
09/01 - THEFT	THEFT OF PROP > OR EQUAL \$100 <\$750 (NOT SHOPLIFT) PC31.03(e2A)	7401 SAMUELL BLVD	ALL OTHER LARCENY
09 - THEFT	THEFT OF PROP (AUTO ACC) > OR EQUAL \$100 <\$750 (NOT EMP)PC31.03(e2A)	7401 SAMUELL BLVD	THEFT OF MOTOR VEHICLE PARTS OR ACCESSORIES
PSE/09 - THEFT	THEFT OF PROP (AUTO ACC) > OR EQUAL \$750 <\$2,500 (NOT EMP) PC31.03 (e3)	7401 SAMUELL BLVD	THEFT OF MOTOR VEHICLE PARTS OR ACCESSORIES
PSE/31- CRIMINAL MISCHIEF	CRIM MISCHIEF > OR EQUAL \$2,500 < \$30K	7401 SAMUELL BLVD	DESTRUCTION/ DAMAGE/ VANDALISM OF PROPERTY
09 - THEFT	BMV	7401 SAMUELL BLVD	THEFT FROM MOTOR VEHICLE
15 - ASSIST OFFICER	POSS MARIJUANA <20Z	7401 SAMUELL BLVD	DRUG/ NARCOTIC VIOLATIONS
11V - BURG MOTOR VEH	BMV	7401 SAMUELL BLVD	THEFT FROM MOTOR VEHICLE
PSE/09 - THEFT	THEFT OF PROP > OR EQUAL \$100 <\$750 (NOT SHOPLIFT) PC31.03(e2A)	7401 SAMUELL BLVD	ALL OTHER LARCENY
41/20 - ROBBERY - IN PROGRESS	ROBBERY OF INDIVIDUAL (AGG)	7401 SAMUELL BLVD	ROBBERY-INDIVIDUAL
20 - ROBBERY	THEFT FROM PERSON	7401 SAMUELL BLVD	ALL OTHER LARCENY
20 - ROBBERY	UNAUTHORIZED USE OF MOTOR VEH - AUTOMOBILE	7401 SAMUELL BLVD	UUMV
09V - UUMV	UNAUTHORIZED USE OF MOTOR VEH - AUTOMOBILE	7401 SAMUELL BLVD	UUMV
11V - BURG MOTOR VEH	CRIM MISCHIEF > OR EQUAL \$100 < \$750	7401 SAMUELL BLVD	DESTRUCTION/ DAMAGE/ VANDALISM OF PROPERTY
40/01 - OTHER	POSSESSION OF DRUG PARAPHERNALIA	7401 SAMUELL BLVD	DRUG EQUIPMENT VIOLATIONS
40/01 - OTHER	POSS CONT SUB PEN GRP 3 < 28G	7401 SAMUELL BLVD	DRUG/ NARCOTIC VIOLATIONS
PSE/11V - BURG MOTOR VEH	BMV	7401 SAMUELL BLVD	THEFT FROM MOTOR VEHICLE
PSE/09 - THEFT	THEFT OF PROP > OR EQUAL \$100 <\$750 (NOT SHOPLIFT) PC31.03(e2A)	7401 SAMUELL BLVD	ALL OTHER LARCENY
15 - ASSIST OFFICER	THEFT OF PROP > OR EQUAL \$100 <\$750 (SHOPLIFT-NOT EMP) PC31.03(e2A)	7401 SAMUELL BLVD	SHOPLIFTING

Signal	Incident	Address	NIBRS Crime
58 - ROUTINE	THEFT OF PROP > OR	7401 SAMUELL	ALL OTHER LARCENY
INVESTIGATION	EQUAL \$2,500 <\$30K (NOT	BLVD	
	SHOPLIFT) PC31.03(e4A)		
6X - MAJOR DIST	ASSAULT -BODILY INJURY	7401 SAMUELL	SIMPLE ASSAULT
(VIOLENCE)	ONLY	BLVD	
6X - MAJOR DIST (VIOLENCE)	ASSAULT -VERBAL THREAT	7401 SAMUELL BLVD	INTIMIDATION
	THEFT OF PROP > OR	7401 SAMUELL	SHOPLIFTING
	EQUAL \$100 <\$750	BLVD	
	(SHOPLIFT-NOT EMP) PC31.03(e2A)		
	CRIM MISCHIEF > OR	7401 SAMUELL	DESTRUCTION/
	EQUAL \$300K	BLVD	DAMAGE/ VANDALISM
			OF PROPERTY
09V-01 UUMV JUST		7401 SAMUELL	UUMV
OCRD	MOTOR VEH - TRUCK OR	BLVD	
OV MALIOD DIOT	BUS	7404 0414511	ONABLE ACCALLET
6X - MAJOR DIST (VIOLENCE)	ASSAULT -BODILY INJURY ONLY	7401 SAMUELL BLVD	SIMPLE ASSAULT
09V - UUMV	UNAUTHORIZED USE OF	7401 SAMUELL	UUMV
	MOTOR VEH - TRUCK OR	BLVD	
DOE/OR THEFT	BUS	7404 0414511	DOOLET BLOUBLE
PSE/09 - THEFT	THEFT FROM PERSON- PICKPOCKE	7401 SAMUELL BLVD	POCKET-PICKING
	THEFT OF PROP > OR	7401 SAMUELL	ALL OTHER LARCENY
	EQUAL \$100 <\$750 (NOT	BLVD	7.22 0 11 12 11 27 11 10 21 11
	SHOPLIFT) PC31.03(e2A)		
09V - UUMV	UNAUTHORIZED USE OF	7401 SAMUELL	UUMV
	MOTOR VEH - AUTOMOBILE	BLVD	
09/01 - THEFT	THEFT OF PROP > OR	7401 SAMUELL	ALL OTHER LARCENY
	EQUAL \$100 <\$750 (NOT SHOPLIFT) PC31.03(e2A)	BLVD	
16A - INJURED	ASSAULT -BODILY INJURY	7401 SAMUELL	SIMPLE ASSAULT
PERSON W/AMB	ONLY	BLVD	S.W. 22 7 (88) (82)
41/11B - BURG	BURGLARY OF BUILDING -	7401 SAMUELL	BURGLARY-BUSINESS
BUSN IN	FORCED ENTRY	BLVD	
PROGRESS			
30 - PRISONER	THEFT OF PROP > OR	7401 SAMUELL	SHOPLIFTING
	EQUAL \$100 <\$750 (SHOPLIFT-NOT EMP)	BLVD	
	PC31.03(e2A)		
30 - PRISONER	THEFT OF PROP > OR	7401 SAMUELL	SHOPLIFTING
	EQUAL \$100 <\$750	BLVD	
	(SHOPLIFT-NOT EMP)		
B05/44/4 5::50	PC31.03(e2A)		TUEST 50 0
PSE/11V - BURG	BMV	7401 SAMUELL	THEFT FROM MOTOR
MOTOR VEH	THEFT OF PROP > OR	BLVD 7401 SAMUELL	VEHICLE SHOPLIFTING
	EQUAL \$100 <\$750	BLVD	OF LIFTING
	(SHOPLIFT-NOT EMP)		
	PC31.03(e2A)		
6X - MAJOR DIST	ASSAULT -FAMILY	7401 SAMUELL	SIMPLE ASSAULT
(VIOLENCE)	VIOLENCE - BODILY INJURY	BLVD	
	ONLY		

Signal	Incident	Address	NIBRS_Crime
	BMV	7401 SAMUELL	THEFT FROM MOTOR
		BLVD	VEHICLE
PSE/11V - BURG	BMV	7401 SAMUELL	THEFT FROM MOTOR
MOTOR VEH		BLVD	VEHICLE
PSE/09 - THEFT	THEFT OF PROP > OR	7401 SAMUELL	ALL OTHER LARCENY
	EQUAL \$750 <\$2,500 (NOT SHOPLIFT) PC31.03(e3)	BLVD	
PSE/11V - BURG	BMV	7401 SAMUELL	THEFT FROM MOTOR
MOTOR VEH	ODIMANIOOLUEE OD	BLVD	VEHICLE
PSE/11V - BURG MOTOR VEH	CRIM MISCHIEF > OR EQUAL \$100 < \$750	7401 SAMUELL BLVD	DESTRUCTION/ DAMAGE/ VANDALISM
			OF PROPERTY
40/01 - OTHER	FORGERY FINANCIAL	7401 SAMUELL	COUNTERFEITING /
20 DDICONED	INSTRUMENT	BLVD 7401 SAMUELL	FORGERY
30 - PRISONER	FRAUD DESTROY REMOVAL CONCEALMENT WRITING	BLVD	FALSE PRETENSES/ SWINDLE/ CONFIDENCE GAME
6XA - MAJOR DIST	ASSAULT -OFFENSIVE	7401 SAMUELL	SIMPLE ASSAULT
AMBULANCE	CONTACT	BLVD	
PSE/11V - BURG	BMV	7401 SAMUELL	THEFT FROM MOTOR
MOTOR VEH		BLVD	VEHICLE
20 - ROBBERY	ASSAULT (AGG) -DEADLY WEAPON	7401 SAMUELL BLVD	AGG ASSAULT - NFV
PSE/09 - THEFT	THEFT OF PROP > OR	7401 SAMUELL	SHOPLIFTING
	EQUAL \$100 <\$750	BLVD	
	(SHOPLIFT-NOT EMP) PC31.03(e2A)		
	BMV	7401 SAMUELL	THEFT FROM MOTOR
		BLVD	VEHICLE
19 - SHOOTING	ASSAULT (AGG) -DISCH	7401 SAMUELL	AGG ASSAULT - NFV
	FIREARM OCC	BLVD	
00) / 04	BLDG/HOUSE/VEH (AGG)	7404 04541511	1111007
09V-01 UUMV JUST OCRD	UNAUTHORIZED USE OF MOTOR VEH - AUTOMOBILE	7401 SAMUELL BLVD	UUMV
58 - ROUTINE	CRIM MISCHIEF >OR EQUAL	7401 SAMUELL	DESTRUCTION/
INVESTIGATION	\$750 < \$2,500	BLVD	DAMAGE/ VANDALISM
IIIV EOTIO/ (ITON	Ψ100 (Ψ2,000		OF PROPERTY
PSE/11V - BURG	BMV	7401 SAMUELL	THEFT FROM MOTOR
MOTOR VEH		BLVD	VEHICLE
09V-01 UUMV JUST	UNAUTHORIZED USE OF	7401 SAMUELL	UUMV
OCRD	MOTOR VEH - AUTOMOBILE	BLVD	
6X - MAJOR DIST (VIOLENCE)	ROBBERY OF INDIVIDUAL	7401 SAMUELL BLVD	ROBBERY-INDIVIDUAL
	THEFT OF PROP (AUTO	7401 SAMUELL	THEFT OF MOTOR
	ACC) > OR EQUAL \$100	BLVD	VEHICLE PARTS OR
	<\$750 (NOT EMP)PC31.03(e2A)		ACCESSORIES
6X - MAJOR DIST	CRIM MISCHIEF >OR EQUAL	7401 SAMUELL	DESTRUCTION/
(VIOLENCE)	\$750 < \$2,500	BLVD	DAMAGE/ VANDALISM
(**************************************	Ψ. 33 , Ψ.,330		OF PROPERTY
	THEFT FROM BUILDING> OR	7401 SAMUELL	THEFT OF BUILDING
	EQUAL \$100<\$750 (NOT	BLVD	
	SHOPLIFT)		

Signal	Incident	Address	NIBRS_Crime
30 - PRISONER	THEFT OF PROP <\$2,500 2+CONV ENH (SHOPLIFT- NOT EMP) PC31.03(f)	7401 SAMUELL BLVD	SHOPLIFTING
	BMV	7401 SAMUELL BLVD	THEFT FROM MOTOR VEHICLE
58 - ROUTINE INVESTIGATION	CREDIT CARD OR DEBIT CARD ABUSE	7401 SAMUELL BLVD	CREDIT CARD/ ATM FRAUD
	BMV	7401 SAMUELL BLVD	THEFT FROM MOTOR VEHICLE
11V - BURG MOTOR VEH	BMV	7401 SAMUELL BLVD	THEFT FROM MOTOR VEHICLE
58 - ROUTINE INVESTIGATION	BMV	7401 SAMUELL BLVD	THEFT FROM MOTOR VEHICLE
15A - ASSIST OFFICER W/AMB	ASSAULT -OFFENSIVE CONTACT	7401 SAMUELL BLVD	SIMPLE ASSAULT
09V - UUMV	UNAUTHORIZED USE OF MOTOR VEH - AUTOMOBILE	7401 SAMUELL BLVD	UUMV
09 - THEFT	THEFT OF PROP > OR EQUAL \$750 <\$2,500 (NOT SHOPLIFT) PC31.03(e3)	7401 SAMUELL BLVD	ALL OTHER LARCENY
09V - UUMV	UNAUTHORIZED USE OF MOTOR VEH - AUTOMOBILE	7401 SAMUELL BLVD	UUMV
11V - BURG MOTOR VEH	BMV	7401 SAMUELL BLVD	THEFT FROM MOTOR VEHICLE
30 - PRISONER	THEFT OF PROP > OR EQUAL \$100 <\$750 ENH (SHOPLIFT-NOT EMP) PC31.03(f)	7401 SAMUELL BLVD	SHOPLIFTING
09/01 - THEFT	THEFT OF PROP > OR EQUAL \$100 <\$750 (NOT SHOPLIFT) PC31.03(e2A)	7401 SAMUELL BLVD	ALL OTHER LARCENY
09 - THEFT	THEFT OF PROP > OR EQUAL \$100 <\$750 (NOT SHOPLIFT) PC31.03(e2A)	7401 SAMUELL BLVD	ALL OTHER LARCENY
16 - INJURED PERSON	ASSAULT -BODILY INJURY ONLY	7401 SAMUELL BLVD	SIMPLE ASSAULT
	THEFT OF PROP > OR EQUAL \$100 BUT <\$750- NOT SHOPLIFT	7401 SAMUELL BLVD	ALL OTHER LARCENY
31/01 - CRIM MIS/PROG/NON FELO	CRIM MISCHIEF > OR EQUAL \$100 < \$750	7401 SAMUELL BLVD	DESTRUCTION/ DAMAGE/ VANDALISM OF PROPERTY
DASV-DIST ACTIVE SHOOTER VEH	ASSAULT (AGG) -DISCH FIREARM OCC BLDG/HOUSE/VEH (AGG)	7401 SAMUELL BLVD	AGG ASSAULT - NFV
55 - TRAFFIC STOP	UNLAWFUL CARRYING WEAPON	7401 SAMUELL BLVD	WEAPON LAW VIOLATIONS
15 - ASSIST OFFICER	THEFT OF PROP > OR EQUAL \$100 <\$750 (SHOPLIFT-NOT EMP) PC31.03(e2A)	7401 SAMUELL BLVD	SHOPLIFTING
30/01 - ODO W/PRISONER	CRIM MISCHIEF > OR EQUAL \$100 < \$750	7401 SAMUELL BLVD	DESTRUCTION/ DAMAGE/ VANDALISM OF PROPERTY

THEFT OF PROP > OR EQUAL \$750 <\$2,500 (NOT SHOPLIFT) PC31.03(e3)	Signal	Incident	Address	NIBRS_Crime
SHOPLIFT   PC31.03(e3)   THEFT OF PROP > OR EQUAL \$2,500 < \$30K (EMPLOYEE) PC31.03(e4A)   BLVD	_	THEFT OF PROP > OR	7401 SAMUELL	ALL OTHER LARCENY
09 - THEFT   THEFT OF PROP > OR EQUAL \$2,500 <\$30K (EMPLOYEE) PC31.03(e4A)		EQUAL \$750 <\$2,500 (NOT	BLVD	
EQUAL \$2,500 < \$30K (EMPLOYEE) PC31.03(e4A)		SHOPLIFT) PC31.03(e3)		
(EMPLOYEE) PC31.03(e4A)	09 - THEFT		7401 SAMUELL	EMBEZZELMENT
6XA - MAJOR DIST AMBULANCE         ASSAULT -BODILY INJURY ONLY         7401 SAMUELL BLVD         SIMPLE ASSAULT           6XA - MAJOR DIST AMBULANCE         ROBBERY OF INDIVIDUAL BLVD         7401 SAMUELL BLVD         ROBBERY-INDIVIDUAL BLVD           68 - ROUTINE INVESTIGATION         BMV         7401 SAMUELL BLVD         THEFT FROM MOTOR VEHICLE           09V - UUMV         UNAUTHORIZED USE OF MOTOR VEH - AUTOMOBILE DISD         7401 SAMUELL BLVD         ALL OTHER LARCENY VEHICLE           09V - UUMV         UNAUTHORIZED USE OF MOTOR VEH - TRUCK OR BUS         BLVD         UUMV           09V - UUMV         UNAUTHORIZED USE OF MOTOR VEH - AUTOMOBILE BLVD         7401 SAMUELL BLVD         UUMV           58 - ROUTINE INVESTIGATION         BMV         7401 SAMUELL BLVD         UUMV           WIC - WALK IN CASE # CONTACT         ASSAULT -FOFFENSIVE CONTACT         7401 SAMUELL BLVD         SIMPLE ASSAULT           VIOLENCE - BODILY INJURY ONLY         7401 SAMUELL BLVD         SIMPLE ASSAULT           PSE/09 - THEFT         THEFT OF PROP > OR EQUAL \$100 <\$750 (NOT SHOPLIFT) PC31.03(e/2A)         7401 SAMUELL BLVD         ALL OTHER LARCENY BLVD           58 - ROUTINE INVESTIGATION         THEFT OF PROP > OR EQUAL \$100 <\$750 (NOT SHOPLIFT) PC31.03(e/2A)         7401 SAMUELL BLVD         ALL OTHER LARCENY BLVD           58 - ROUTINE INVESTIGATION         UNAUTHORIZED USE OF MOTOR VEH - AUTOMOBILE BLVD         THEF			BLVD	
AMBULANCE   ONLY   BLVD		, , ,		
6XA - MAJOR DIST AMBULANCE         ROBBERY OF INDIVIDUAL BLVD         7401 SAMUELL BLVD         ROBBERY-INDIVIDUAL BLVD         ROBBERY-INDIVIDUAL HEFT FROM MOTOR VEHICLE           09V - UUMV         UNAUTHORIZED USE OF MOTOR VEH - AUTOMOBILE THEFT OF PROP > 6100 - OTHER THAN SHOPLIFT 09V - UUMV         7401 SAMUELL BLVD         ALL OTHER LARCENY VEHICLE           09V - UUMV         UNAUTHORIZED USE OF MOTOR VEH - TRUCK OR BUS         7401 SAMUELL BLVD         UUMV           09V - UUMV         UNAUTHORIZED USE OF MOTOR VEH - AUTOMOBILE BUS         7401 SAMUELL BLVD         UUMV           58 - ROUTINE INVESTIGATION         BMV         7401 SAMUELL BLVD         THEFT FROM MOTOR VEHICLE           58 - ROUTINE INVESTIGATION         ASSAULT -FFENSIVE CONTACT         7401 SAMUELL BLVD         SIMPLE ASSAULT           6X - MAJOR DIST (VIOLENCE)         ASSAULT -FFENSIVE CONTACT         7401 SAMUELL BLVD         SIMPLE ASSAULT           6X - ROUTINE INVESTIGATION         ASSAULT -FAMILY VIOLENCE - BODILY INJURY ONLY         THEFT OF PROP > OR EQUAL \$100 < \$750 (NOT SHOPLIFT) PC31.03(e2A)         7401 SAMUELL BLVD         ALL OTHER LARCENY SIMPLE ASSAULT           68 - ROUTINE INVESTIGATION         THEFT OF PROP > OR EQUAL \$2,500 < \$30K (EMPLOYEE) PC31.03(e2A)         7401 SAMUELL BLVD         ALL OTHER LARCENY ALL OTHER LARCENY           68 - ROUTINE INVESTIGATION         UNAUTHORIZED USE OF MOTOR VEH - AUTOMOBILE CRIM MISCHIEF > OR EQUAL \$100 < \$750 (SHOPLIFT-NOT EMP) PC31.03(e2A)         740				SIMPLE ASSAULT
AMBULANCE         BMV         7401 SAMUELL BLVD         THEFT FROM MOTOR VEHICLE           58 - ROUTINE INVESTIGATION         UNAUTHORIZED USE OF MOTOR VEH - AUTOMOBILE THEFT OF PROP <\$100 - OTHER THAN SHOPLIFT BLVD				
58 - ROUTINE   NOTOR VEH - AUTOMOBILE   BLVD   THEFT FROM MOTOR VEH - AUTOMOBILE   BLVD   THOR LARCENY		ROBBERY OF INDIVIDUAL		ROBBERY-INDIVIDUAL
INVESTIGATION			The state of the s	
09V - UUMV		BMV		
MOTOR VEH - AUTOMOBILE   BLVD			The state of the s	
THEFT OF PROP \$100 - OTHER THAN SHOPLIFT   BLVD	09V - UUMV			UUMV
OTHER THAN SHOPLIFT				111 071150 1 45 05 107
09V - UUMV         UNAUTHORIZED USE OF MOTOR VEH - TRUCK OR BUS         7401 SAMUELL BLVD         UUMV           09V - UUMV         UNAUTHORIZED USE OF MOTOR VEH - AUTOMOBILE BLVD         7401 SAMUELL BLVD         UUMV           58 - ROUTINE INVESTIGATION         BMV         7401 SAMUELL BLVD         THEFT FROM MOTOR VEHICLE           WIC - WALK IN CASE #         CONTACT         7401 SAMUELL SIMPLE ASSAULT         SIMPLE ASSAULT           CASE #         CONTACT         PA01 SAMUELL SIMPLE ASSAULT         SIMPLE ASSAULT           (VIOLENCE)         VIOLENCE - BODILY INJURY ONLY         PA01 SAMUELL SIMPLE ASSAULT         SIMPLE ASSAULT           PSE/09 - THEFT         THEFT OF PROP > OR EQUAL \$100 <\$750 (NOT SHOPLIFT) PC31.03(e2A)				ALL OTHER LARCENY
MOTOR VEH - TRUCK OR BUS	00)/ 11/11/11/			111184)/
BUS	09V - UUMV			UUMV
09V - UUMV         UNAUTHORIZED USE OF MOTOR VEH - AUTOMOBILE         7401 SAMUELL BLVD         UUMV           58 - ROUTINE INVESTIGATION         BMV         7401 SAMUELL BLVD         THEFT FROM MOTOR VEHICLE           WIC - WALK IN CASE # CONTACT BLVD         ASSAULT -OFFENSIVE CONTACT BLVD         7401 SAMUELL VEHICLE         SIMPLE ASSAULT VIOLENCE)           (VIOLENCE)         VIOLENCE - BODILY INJURY ONLY         NOLY         ALL OTHER LARCENY           PSE/09 - THEFT         THEFT OF PROP > OR EQUAL \$100 <\$750 (NOT SHOPLIFT) PC31.03(e2A)			BLAD	
MOTOR VEH - AUTOMOBILE   BLVD   THEFT FROM MOTOR	00\/		7404 CAMUELL	1 11 15 45 /
S8 - ROUTINE   NVESTIGATION   SASAULT -OFFENSIVE   CONTACT   BLVD   SIMPLE ASSAULT   CONTACT   SIMPLE ASSAULT   CONTACT   BLVD   SIMPLE ASSAULT   CONTACT   CONTACT   BLVD   SIMPLE ASSAULT   CONTACT   CONTAC	109V - UUIVIV			UUMV
INVESTIGATION	50 DOLITINE		The state of the s	THEET EDOM MOTOR
WIC - WALK IN CASE # CONTACT		DIVIV		
CASE # 6X - MAJOR DIST (VIOLENCE)         CONTACT ASSAULT - FAMILY VIOLENCE - BODILY INJURY ONLY         BLVD         7401 SAMUELL BLVD         SIMPLE ASSAULT           PSE/09 - THEFT PSE/09 - THEFT         THEFT OF PROP > OR EQUAL \$100 < \$750 (NOT SHOPLIFT) PC31.03(e2A)         7401 SAMUELL BLVD         ALL OTHER LARCENY           58 - ROUTINE INVESTIGATION         THEFT OF PROP > OR EQUAL \$100 < \$750 (NOT SHOPLIFT) PC31.03(e2A)         7401 SAMUELL BLVD         EMBEZZELMENT           58 - ROUTINE EQUAL \$2,500 < \$30K (EMPLOYEE) PC31.03(e4A)         T401 SAMUELL BLVD         EMBEZZELMENT           58 - ROUTINE INVESTIGATION         UNAUTHORIZED USE OF MOTOR VEH - AUTOMOBILE         7401 SAMUELL BLVD         UNUMV DAMAGE/ VANDALISM OF PROPERTY           30 - PRISONER         THEFT OF PROP > OR EQUAL \$100 < \$750 (SHOPLIFT-NOT EMP) PC31.03(e2A)         7401 SAMUELL BLVD         DESTRUCTION/ DAMAGE/ VANDALISM OF PROPERTY           30 - PRISONER         THEFT OF PROP > OR EQUAL \$100 < \$750 (SHOPLIFT-NOT EMP) PC31.03(e2A)         7401 SAMUELL BLVD         SHOPLIFTING           11V - BURG MOTOR VEH         BMV         7401 SAMUELL BLVD         THEFT FROM MOTOR VEHICLE           11V - BURG         BMV         7401 SAMUELL         THEFT FROM MOTOR		ASSALILT -OFFENSIVE	The state of the s	L.
6X - MAJOR DIST (VIOLENCE)         ASSAULT -FAMILY VIOLENCE - BODILY INJURY ONLY         7401 SAMUELL BLVD         SIMPLE ASSAULT           PSE/09 - THEFT         THEFT OF PROP > OR EQUAL \$100 < \$750 (NOT SHOPLIFT) PC31.03(e2A)         7401 SAMUELL BLVD         ALL OTHER LARCENY           58 - ROUTINE INVESTIGATION         THEFT OF PROP > OR EQUAL \$100 < \$750 (NOT SHOPLIFT) PC31.03(e2A)         7401 SAMUELL BLVD         ALL OTHER LARCENY           09 - THEFT         THEFT OF PROP > OR EQUAL \$2,500 < \$30K (EMPLOYEE) PC31.03(e4A)         T401 SAMUELL BLVD         EMBEZZELMENT           58 - ROUTINE INVESTIGATION         UNAUTHORIZED USE OF EQUAL \$100 < \$750				SIMIFEE ASSAULT
VIOLENCE   VIOLENCE - BODILY INJURY ONLY				SIMPLE ASSALILT
ONLY				GIIVII EE AGGAGET
THEFT OF PROP > OR EQUAL \$100 <\$750 (NOT SHOPLIFT) PC31.03(e2A)	(VIOLLINOL)		BLVB	
EQUAL \$100 <\$750 (NOT SHOPLIFT) PC31.03(e2A)	PSE/09 - THEFT		7401 SAMUELL	ALL OTHER LARCENY
SHOPLIFT) PC31.03(e2A)				
THEFT OF PROP > OR				
SHOPLIFT) PC31.03(e2A)	58 - ROUTINE		7401 SAMUELL	ALL OTHER LARCENY
09 - THEFT         THEFT OF PROP > OR EQUAL \$2,500 <\$30K (EMPLOYEE) PC31.03(e4A)		EQUAL \$100 <\$750 (NOT		
EQUAL \$2,500 <\$30K		SHOPLIFT) PC31.03(e2A)		
(EMPLOYEE) PC31.03(e4A)	09 - THEFT	THEFT OF PROP > OR	7401 SAMUELL	EMBEZZELMENT
THEFT OF PROP > OR EQUAL \$100 < \$750			BLVD	
INVESTIGATION				
CRIM MISCHIEF > OR				UUMV
EQUAL \$100 < \$750	INVESTIGATION			
OF PROPERTY				
THEFT OF PROP > OR		EQUAL \$100 < \$750	BLVD	
EQUAL \$100 <\$750	20 DDIOONED	THEFT OF DOOR OR	7404 0 4 5 4 1 5 1	
(SHOPLIFT-NOT EMP)       PC31.03(e2A)         30 - PRISONER       THEFT OF PROP > OR EQUAL \$100 <\$750 (SHOPLIFT-NOT EMP) PC31.03(e2A)	30 - PRISONER			SHOPLIFTING
PC31.03(e2A)       7401 SAMUELL       SHOPLIFTING         30 - PRISONER       THEFT OF PROP > OR EQUAL \$100 <\$750 (SHOPLIFT-NOT EMP) PC31.03(e2A)			DLVU	
30 - PRISONER         THEFT OF PROP > OR EQUAL \$100 <\$750 (SHOPLIFT-NOT EMP) PC31.03(e2A)		,		
EQUAL \$100 <\$750   BLVD	30 - PRISONER		7401 SAMHELL	SHOPI IETING
(SHOPLIFT-NOT EMP) PC31.03(e2A)  11V - BURG MOTOR VEH  11V - BURG BMV  7401 SAMUELL VEHICLE  11V - BURG BMV  7401 SAMUELL THEFT FROM MOTOR THEFT FROM MOTOR	JO - I INIOONLIN			
PC31.03(e2A)         7401 SAMUELL         THEFT FROM MOTOR           MOTOR VEH         BLVD         VEHICLE           11V - BURG         BMV         7401 SAMUELL         THEFT FROM MOTOR				
11V - BURG MOTOR VEHBMV7401 SAMUELL BLVDTHEFT FROM MOTOR VEHICLE11V - BURGBMV7401 SAMUELLTHEFT FROM MOTOR		,		
MOTOR VEH BLVD VEHICLE 11V - BURG BMV 7401 SAMUELL THEFT FROM MOTOR	11V - BURG	, ,	7401 SAMUELI	THEFT FROM MOTOR
11V - BURG BMV 7401 SAMUELL THEFT FROM MOTOR				
		BMV		

Signal	Incident	Address	NIBRS_Crime
11V/01 - BURG MOTOR VEH	BMV	7401 SAMUELL BLVD	THEFT FROM MOTOR VEHICLE
6XE - DISTURBANCE EMERGENCY	ASSAULT -FAM VIO, PREV CONV - BOD INJ ONLY	7401 SAMUELL BLVD	SIMPLE ASSAULT
09V - UUMV	UNAUTHORIZED USE OF MOTOR VEH - TRUCK OR BUS	7401 SAMUELL BLVD	UUMV
6X - MAJOR DIST (VIOLENCE)	ASSAULT -VERBAL THREAT	7401 SAMUELL BLVD	INTIMIDATION
	THEFT OF PROP <\$100 - OTHER THAN SHOPLIFT	7401 SAMUELL BLVD	ALL OTHER LARCENY
09 - THEFT	THEFT OF PROP > OR EQUAL \$100 <\$750 (NOT SHOPLIFT) PC31.03(e2A)	7401 SAMUELL BLVD	ALL OTHER LARCENY
09/01 - THEFT	THEFT OF PROP > OR EQUAL \$100 <\$750 (NOT SHOPLIFT) PC31.03(e2A)	7401 SAMUELL BLVD	ALL OTHER LARCENY
04 - 911 HANG UP	ASSAULT -VERBAL THREAT	7401 SAMUELL BLVD	INTIMIDATION
	BMV	7401 SAMUELL BLVD	THEFT FROM MOTOR VEHICLE
11V - BURG MOTOR VEH	BMV	7401 SAMUELL BLVD	THEFT FROM MOTOR VEHICLE
09V - UUMV	UNAUTHORIZED USE OF MOTOR VEH - TRUCK OR BUS	7401 SAMUELL BLVD	UUMV
PSE/11V - BURG MOTOR VEH	BMV	7401 SAMUELL BLVD	THEFT FROM MOTOR VEHICLE
15 - ASSIST OFFICER	ASSAULT (AGG) -PUB SERV (AGG, LAW ENF)	7401 SAMUELL BLVD	AGG ASSAULT - NFV
PSE/11V - BURG MOTOR VEH	BMV	7401 SAMUELL BLVD	THEFT FROM MOTOR VEHICLE
	THEFT OF PROP (AUTO ACC) > OR EQUAL \$100 <\$750 (NOT EMP)PC31.03(e2A)	7401 SAMUELL BLVD	THEFT OF MOTOR VEHICLE PARTS OR ACCESSORIES
11V - BURG MOTOR VEH	BMV	7401 SAMUELL BLVD	THEFT FROM MOTOR VEHICLE
	THEFT OF PROP (AUTO ACC) > OR EQUAL \$100 <\$750 (NOT EMP)PC31.03(e2A)	7401 SAMUELL BLVD	THEFT OF MOTOR VEHICLE PARTS OR ACCESSORIES
09 - THEFT	THEFT OF PROP > OR EQUAL \$100 <\$750 (NOT SHOPLIFT) PC31.03(e2A)	7401 SAMUELL BLVD	ALL OTHER LARCENY
09V-01 UUMV JUST OCRD	UNAUTHORIZED USE OF MOTOR VEH - TRUCK OR BUS	7401 SAMUELL BLVD	UUMV
6X - MAJOR DIST (VIOLENCE)	THEFT OF PROP > OR EQUAL \$750 <\$2,500 (SHOPLIFT-NOT EMP) PC31.03(e3)	7401 SAMUELL BLVD	SHOPLIFTING

Signal	Incident	Address	NIBRS_Crime
09V - UUMV	UNAUTHORIZED USE OF	7401 SAMUELL	UUMV
	MOTOR VEH - AUTOMOBILE	BLVD	
09V - UUMV	UNAUTHORIZED USE OF	7401 SAMUELL	UUMV
09 - THEFT	MOTOR VEH - AUTOMOBILE THEFT OF PROP > OR	BLVD 7401 SAMUELL	ALL OTHER LARCENY
09 - IHEFI	EQUAL \$100 <\$750 (NOT	BLVD	ALL OTHER LARGENT
	SHOPLIFT) PC31.03(e2A)	DEVD	
30 - PRISONER	THEFT OF PROP <\$2,500	7401 SAMUELL	SHOPLIFTING
	2+CONV ENH (SHOPLIFT-	BLVD	
	NOT EMP) PC31.03(f)		
09V-01 UUMV JUST	UNAUTHORIZED USE OF	7401 SAMUELL	UUMV
OCRD	MOTOR VEH - TRUCK OR	BLVD	
CV MA IOD DICT	BUS ROBBERY OF INDIVIDUAL	7401 SAMUELL	ROBBERY-INDIVIDUAL
6X - MAJOR DIST (VIOLENCE)	ROBBERT OF INDIVIDUAL	BLVD	ROBBER 1-INDIVIDUAL
11V - BURG	BMV (OF AUTO	7401 SAMUELL	THEFT OF MOTOR
MOTOR VEH	ACCESSORY) (P.C. 30.04(A))	BLVD	VEHICLE PARTS OR
			ACCESSORIES
09V - UUMV	UNAUTHORIZED USE OF	7401 SAMUELL	UUMV
	MOTOR VEH - TRUCK OR	BLVD	
44)/ BUDO	BUS	7404 04541511	THEFT FROM MOTOR
11V - BURG MOTOR VEH	BMV	7401 SAMUELL	THEFT FROM MOTOR
11V/01 - BURG	UNAUTHORIZED USE OF	BLVD 7401 SAMUELL	VEHICLE UUMV
MOTOR VEH	MOTOR VEH - (ATT)	BLVD	GOWY
	AUTOMOBILE		
6X - MAJOR DIST	ASSAULT -BODILY INJURY	7401 SAMUELL	SIMPLE ASSAULT
(VIOLENCE)	ONLY	BLVD	
15 - ASSIST	THEFT OF PROP > OR	7401 SAMUELL	SHOPLIFTING
OFFICER	EQUAL \$100 <\$750 ENH	BLVD	
	(SHOPLIFT-NOT EMP) PC31.03(f)		
11V - BURG	BMV	7401 SAMUELL	THEFT FROM MOTOR
MOTOR VEH		BLVD	VEHICLE
6X - MAJOR DIST	ASSAULT -BODILY INJURY	7401 SAMUELL	SIMPLE ASSAULT
(VIOLENCE)	ONLY	BLVD	
20 - ROBBERY	ROBBERY OF INDIVIDUAL	7401 SAMUELL	ROBBERY-INDIVIDUAL
00)/ 11111111/	(AGG)	BLVD	1111007
09V - UUMV	UNAUTHORIZED USE OF MOTOR VEH - AUTOMOBILE	7401 SAMUELL BLVD	UUMV
09 - THEFT	TRADEMARK	7401 SAMUELL	COUNTERFEITING /
OS TITLET	COUNTERFEITING > OR	BLVD	FORGERY
	EQUAL TO \$750 < \$2500		
	PC32.23 (e3)		
09/01 - THEFT	THEFT FROM PERSON-	7401 SAMUELL	PURSE-SNATCHING
15 100105	PURSE SNATC	BLVD	
15 - ASSIST	FAIL TO ID -FUGITIVE	7401 SAMUELL	FALSE PRETENSES/
OFFICER	INTENT GIVE FALSE INFO	BLVD	SWINDLE/ CONFIDENCE GAME
09V - UUMV	UNAUTHORIZED USE OF	7401 SAMUELL	UUMV GAME
OUV - OUIVIV	MOTOR VEH - AUTOMOBILE	BLVD	GOIVIV
20 - ROBBERY	THEFT OF PROP <\$100 -	7401 SAMUELL	ALL OTHER LARCENY
	OTHER THAN SHOPLIFT	BLVD	

Signal	Incident	Address	NIBRS_Crime
6X - MAJOR DIST (VIOLENCE)	ROBBERY OF INDIVIDUAL	7401 SAMUELL BLVD	ROBBERY-INDIVIDUAL
ODJ - OFF DUTY JOB	THEFT OF PROP > OR EQUAL \$100 <\$750 (SHOPLIFT-NOT EMP) PC31.03(e2A)	7401 SAMUELL BLVD	SHOPLIFTING
ODJ - OFF DUTY JOB	THEFT OF PROP > OR EQUAL \$100 <\$750 (SHOPLIFT-NOT EMP) PC31.03(e2A)	7401 SAMUELL BLVD	SHOPLIFTING
ODJ - OFF DUTY JOB	THEFT OF PROP <\$100 - SHOPLIFTING - (NOT BY EMPLOYEE)	7401 SAMUELL BLVD	SHOPLIFTING
09/01 - THEFT	THEFT OF PROP > OR EQUAL \$750 <\$2,500 (NOT SHOPLIFT) PC31.03(e3)	7401 SAMUELL BLVD	ALL OTHER LARCENY
58 - ROUTINE INVESTIGATION	THEFT OF PROP > OR EQUAL \$100 <\$750 ENH (SHOPLIFT-NOT EMP) PC31.03(f)	7401 SAMUELL BLVD	SHOPLIFTING
ODJ - OFF DUTY JOB	THEFT OF PROP > OR EQUAL \$100 <\$750 (SHOPLIFT-NOT EMP) PC31.03(e2A)	7401 SAMUELL BLVD	SHOPLIFTING
58 - ROUTINE INVESTIGATION	THEFT OF PROP > OR EQUAL \$750 <\$2,500 (NOT SHOPLIFT) PC31.03(e3)	7401 SAMUELL BLVD	ALL OTHER LARCENY
PSE/11V - BURG MOTOR VEH	BMV	7401 SAMUELL BLVD	THEFT FROM MOTOR VEHICLE
30 - PRISONER	THEFT OF PROP > OR EQUAL \$750 <\$2,500 (SHOPLIFT-NOT EMP) PC31.03(e3)	7401 SAMUELL BLVD	SHOPLIFTING
6X - MAJOR DIST (VIOLENCE)	POSS CONT SUB PEN GRP 1 > OR EQUAL 4G<200G	7401 SAMUELL BLVD	DRUG/ NARCOTIC VIOLATIONS
11V - BURG MOTOR VEH	BMV	7401 SAMUELL BLVD	THEFT FROM MOTOR VEHICLE
09V - UUMV	UNAUTHORIZED USE OF MOTOR VEH - TRUCK OR BUS	7401 SAMUELL BLVD	UUMV
11V - BURG MOTOR VEH	BMV (OF AUTO ACCESSORY) (P.C. 30.04(A))	7401 SAMUELL BLVD	THEFT OF MOTOR VEHICLE PARTS OR ACCESSORIES
6X - MAJOR DIST (VIOLENCE)	ASSAULT -BODILY INJURY ONLY	7401 SAMUELL BLVD	SIMPLE ASSAULT
09V - UUMV	THEFT OF PROP (AUTO ACC) <\$100 - (NOT EMP)	7401 SAMUELL BLVD	THEFT OF MOTOR VEHICLE PARTS OR ACCESSORIES
11V - BURG MOTOR VEH	CRIM MISCHIEF > OR EQUAL \$100 < \$750	7401 SAMUELL BLVD	DESTRUCTION/ DAMAGE/ VANDALISM OF PROPERTY
58 - ROUTINE INVESTIGATION	THEFT OF PROP > OR EQUAL \$100 <\$750 (NOT SHOPLIFT) PC31.03(e2A)	7401 SAMUELL BLVD	ALL OTHER LARCENY

Signal	Incident	Address	NIBRS_Crime
11V - BURG	BMV	7401 SAMUELL	THEFT FROM MOTOR
MOTOR VEH		BLVD	VEHICLE
09 - THEFT	THEFT OF PROP (AUTO	7401 SAMUELL	THEFT OF MOTOR
	ACC) > OR EQUAL \$750	BLVD	VEHICLE PARTS OR
	<\$2,500 (NOT EMP) PC31.03		ACCESSORIES
	(e3)		
40 - OTHER	SECURE EXECUTION DOC	7401 SAMUELL	FALSE PRETENSES/
	DECEPTION > OR EQUAL	BLVD	SWINDLE/
40. 0110071110	TO \$100 BUT <\$750	7404 04541511	CONFIDENCE GAME
19 - SHOOTING	ASSAULT (AGG) -DEADLY WEAPON	7401 SAMUELL BLVD	AGG ASSAULT - NFV
6X - MAJOR DIST	ASSAULT -BODILY INJURY	7401 SAMUELL	SIMPLE ASSAULT
(VIOLENCE)	ONLY	BLVD	SIMPLE ASSAULT
09 - THEFT	THEFT OF PROP > OR	7401 SAMUELL	ALL OTHER LARCENY
00 11121 1	EQUAL \$100 <\$750 (NOT	BLVD	/ LE OTTEN EXTROCTOR
	SHOPLIFT) PC31.03(e2A)		
58 - ROUTINE	FORGERY FINANCIÀL	7401 SAMUELL	COUNTERFEITING /
INVESTIGATION	INSTRUMENT	BLVD	FORGERY
6X - MAJOR DIST	ASSAULT -BODILY INJURY	7401 SAMUELL	SIMPLE ASSAULT
(VIOLENCE)	ONLY	BLVD	
09 - THEFT	THEFT OF PROP > OR	7401 SAMUELL	ALL OTHER LARCENY
	EQUAL \$100 <\$750 (NOT	BLVD	
50 DOUTING	SHOPLIFT) PC31.03(e2A)	7404 04541511	DODDEDY INDIVIDUAL
58 - ROUTINE	ROBBERY OF INDIVIDUAL	7401 SAMUELL BLVD	ROBBERY-INDIVIDUAL
INVESTIGATION 6X - MAJOR DIST	(AGG) ASSAULT -FAM VIOL	7401 SAMUELL	SIMPLE ASSAULT
(VIOLENCE)	OFFENSIVE CONTACT PC	BLVD	SIMPLE ASSAULT
(VIOLEIVOL)	22.01(A)(3)	BEVB	
15 - ASSIST	ASSAULT -PUB SERV	7401 SAMUELL	SIMPLE ASSAULT
OFFICER	(PEACE OFFICER/JUDGE)	BLVD	
58 - ROUTINE	THEFT OF PROP > OR	7401 SAMUELL	ALL OTHER LARCENY
INVESTIGATION	EQUAL \$100 <\$750 (NOT	BLVD	
	SHOPLIFT) PC31.03(e2A)		
6X - MAJOR DIST	PROHIBITED WEAPON	7401 SAMUELL	WEAPON LAW
(VIOLENCE)	KNUCKLES	BLVD	VIOLATIONS
20 - ROBBERY	THEFT FROM PERSON (ATT)	7401 SAMUELL	PURSE-SNATCHING
58 - ROUTINE	PURSE SNATCH CREDIT CARD OR DEBIT	BLVD 7401 SAMUELL	CREDIT CARD/ ATM
INVESTIGATION	CARD ABUSE	BLVD	FRAUD
09 - THEFT	THEFT OF PROP > OR	7401 SAMUELL	ALL OTHER LARCENY
00 11121 1	EQUAL \$100 <\$750 (NOT	BLVD	ALE OTTEN EARCENT
	SHOPLIFT) PC31.03(e2A)		
6X - MAJOR DIST	ASSAULT -FAM VIO, IMPED	7401 SAMUELL	SIMPLE ASSAULT
(VIOLENCE)	BREATH/CIRC - NO LOSS OF	BLVD	
	CONSC		
58 - ROUTINE	THEFT OF PROP <\$100 -	7401 SAMUELL	ALL OTHER LARCENY
INVESTIGATION	OTHER THAN SHOPLIFT	BLVD	
6X - MAJOR DIST	ASSAULT -VERBAL THREAT	7401 SAMUELL	INTIMIDATION
(VIOLENCE)	LINALITUODIZED LIGE OF	BLVD	1111007
11V - BURG	UNAUTHORIZED USE OF	7401 SAMUELL	UUMV
MOTOR VEH	MOTOR VEH - (ATT) TRUCK OR BUS	BLVD	
41/20 - ROBBERY -	ROBBERY OF INDIVIDUAL	7401 SAMUELL	ROBBERY-INDIVIDUAL
IN PROGRESS	(AGG)	BLVD	NODDENT INDIVIDUAL
			1

Signal	Incident	Address	NIBRS_Crime
58 - ROUTINE	THEFT OF PROP > OR	7401 SAMUELL	ALL OTHER LARCENY
INVESTIGATION	EQUAL \$100 <\$750 (NOT	BLVD	
	SHOPLIFT) PC31.03(e2A)		
6XA - MAJOR DIST	ASSAULT -OFFENSIVE	7401 SAMUELL	SIMPLE ASSAULT
AMBULANCE	CONTACT	BLVD	ODADLE ACCALLE
6X - MAJOR DIST (VIOLENCE)	ASSAULT -OFFENSIVE CONTACT	7401 SAMUELL BLVD	SIMPLE ASSAULT
6XA - MAJOR DIST	ASSAULT -FAM VIOL	7401 SAMUELL	SIMPLE ASSAULT
AMBULANCE	OFFENSIVE CONTACT PC 22.01(A)(3)	BLVD	
31/01 - CRIM	CRIM MISCHIEF >OR EQUAL	7401 SAMUELL	DESTRUCTION/
MIS/PROG/NON FELO	\$750 < \$2,500	BLVD	DAMAGE/ VANDALISM OF PROPERTY
11V - BURG	BMV	7401 SAMUELL	THEFT FROM MOTOR
MOTOR VEH		BLVD	VEHICLE
6X - MAJOR DIST (VIOLENCE)	BURGLARY OF BUILDING - NO FORCED ENTRY	7401 SAMUELL BLVD	BURGLARY-BUSINESS
30 - PRISONER	THEFT OF PROP > OR	7401 SAMUELL	SHOPLIFTING
	EQUAL \$100 <\$750	BLVD	
	(SHOPLIFT-NOT EMP)		
44\//04 DLIDO	PC31.03(e2A) BMV	7404 CAMUELL	THEFT FROM MOTOR
11V/01 - BURG MOTOR VEH	BIVIV	7401 SAMUELL BLVD	VEHICLE
20 - ROBBERY	ROBBERY OF INDIVIDUAL	7401 SAMUELL	ROBBERY-INDIVIDUAL
20 ROBBERT	TROBBERT OF INDIVIDUAL	BLVD	
20 - ROBBERY	ROBBERY OF INDIVIDUAL	7401 SAMUELL BLVD	ROBBERY-INDIVIDUAL
30 - PRISONER	THEFT OF PROP > OR	7401 SAMUELL	SHOPLIFTING
	EQUAL \$100 <\$750	BLVD	
	(SHOPLIFT-NOT EMP)		
09 - THEFT	PC31.03(e2A) THEFT FROM PERSON-	7401 SAMUELL	POCKET-PICKING
09-111271	PICKPOCKE	BLVD	FOCKET-FICKING
11V - BURG	BMV	7401 SAMUELL	THEFT FROM MOTOR
MOTOR VEH		BLVD	VEHICLE
58 - ROUTINE INVESTIGATION	UNAUTHORIZED USE OF MOTOR VEH - AUTOMOBILE	7401 SAMUELL BLVD	UUMV
11V - BURG	BMV	7401 SAMUELL	THEFT FROM MOTOR
MOTOR VEH	Bivit	BLVD	VEHICLE
20 - ROBBERY	THEFT FROM PERSON	7401 SAMUELL BLVD	ALL OTHER LARCENY
11V - BURG	CRIM MISCHIEF > OR	7401 SAMUELL	DESTRUCTION/
MOTOR VEH	EQUAL \$100 < \$750	BLVD	DAMAGE/ VANDALISM
			OF PROPERTY
11V - BURG	BMV (OF AUTO	7401 SAMUELL	THEFT OF MOTOR
MOTOR VEH	ACCESSORY) (P.C. 30.04(A))	BLVD	VEHICLE PARTS OR ACCESSORIES
11V - BURG	BMV	7401 SAMUELL	THEFT FROM MOTOR
MOTOR VEH 11V - BURG	BMV	BLVD 7401 SAMUELL	VEHICLE THEFT FROM MOTOR
MOTOR VEH	DIVI V	BLVD	VEHICLE
30 - PRISONER	THEFT OF PROP > OR	7401 SAMUELL	SHOPLIFTING
	EQUAL \$100 <\$750 ENH	BLVD	

Signal	Incident	Address	NIBRS_Crime
	(SHOPLIFT-NOT EMP) PC31.03(f)		
31 - CRIMINAL MISCHIEF	CRIM MISCHIEF <\$100	7401 SAMUELL BLVD	DESTRUCTION/ DAMAGE/ VANDALISM OF PROPERTY
40 - OTHER	FORGERY FINANCIAL INSTRUMENT	7401 SAMUELL BLVD	COUNTERFEITING / FORGERY
11V - BURG MOTOR VEH	BMV	7401 SAMUELL BLVD	THEFT FROM MOTOR VEHICLE
09V - UUMV	UNAUTHORIZED USE OF MOTOR VEH - AUTOMOBILE	7401 SAMUELL BLVD	UUMV
PSE/09 - THEFT	THEFT OF PROP (AUTO ACC) <\$100 - (NOT EMP)	7401 SAMUELL BLVD	THEFT OF MOTOR VEHICLE PARTS OR ACCESSORIES
6X - MAJOR DIST (VIOLENCE)	ASSAULT -FAM VIO, IMPED BREATH/CIRC - NO LOSS OF CONSC	7401 SAMUELL BLVD	SIMPLE ASSAULT
58 - ROUTINE INVESTIGATION	UNAUTHORIZED USE OF MOTOR VEH - AUTOMOBILE	7401 SAMUELL BLVD	UUMV
09 - THEFT	THEFT OF PROP > OR EQUAL \$100 <\$750 (SHOPLIFT-NOT EMP) PC31.03(e2A)	7401 SAMUELL BLVD	SHOPLIFTING
11B - BURG OF BUS	THEFT OF PROP > OR EQUAL \$750 <\$2,500 (SHOPLIFT-NOT EMP) PC31.03(e3)	7401 SAMUELL BLVD	SHOPLIFTING
30 - PRISONER	THEFT OF PROP > OR EQUAL \$100 <\$750 (SHOPLIFT-NOT EMP) PC31.03(e2A)	7401 SAMUELL BLVD	SHOPLIFTING
30 - PRISONER	THEFT OF PROP > OR EQUAL \$100 <\$750 ENH (SHOPLIFT-NOT EMP) PC31.03(f)	7401 SAMUELL BLVD	SHOPLIFTING
09V - UUMV	UNAUTHORIZED USE OF MOTOR VEH - AUTOMOBILE	7401 SAMUELL BLVD	UUMV
20 - ROBBERY	THEFT FROM PERSON	7401 SAMUELL BLVD	ALL OTHER LARCENY
31 - CRIMINAL MISCHIEF	CRIM MISCHIEF > OR EQUAL \$100 < \$750	7401 SAMUELL BLVD	DESTRUCTION/ DAMAGE/ VANDALISM OF PROPERTY
31 - CRIMINAL MISCHIEF	CRIM MISCHIEF > OR EQUAL \$100 < \$750	7401 SAMUELL BLVD	DESTRUCTION/ DAMAGE/ VANDALISM OF PROPERTY
30 - PRISONER	THEFT OF PROP > OR EQUAL \$100 <\$750 (SHOPLIFT-NOT EMP) PC31.03(e2A)	7401 SAMUELL BLVD	SHOPLIFTING
PSE/09 - THEFT	THEFT OF PROP <\$100 - OTHER THAN SHOPLIFT	7401 SAMUELL BLVD	ALL OTHER LARCENY

Signal	Incident	Address	NIBRS_Crime
30 - PRISONER	THEFT OF PROP > OR EQUAL \$100 <\$750 (SHOPLIFT-NOT EMP) PC31.03(e2A)	7401 SAMUELL BLVD	SHOPLIFTING
ODJ - OFF DUTY JOB	FORGERY GOVT/NATIONAL INST/MONEY/SECURITY	7401 SAMUELL BLVD	COUNTERFEITING / FORGERY

# <u>Arrests</u>

Incident	Date	Address	NIBRS_CRIME	Description
# 095989-	5/31/2021	7401	SHOPLIFTING	THEFT OF PROP <\$2,500 2+PREV
2021	0/01/2021	SAMUELL BLVD		CONV (SHOPLFT-NOT EMP) PC31.03(e4D)
095989- 2021	5/31/2021	7401 SAMUELL BLVD	ALL OTHER OFFENSES	RESIST ARREST SEARCH OR TRANSPORT
095989- 2021	5/31/2021	7401 SAMUELL BLVD	WARRANT HOLD (NOT A DPD WARRANT)	WARRANT HOLD (NOT A DPD WARRANT)
094633- 2021	5/29/2021	7401 SAMUELL BLVD	SHOPLIFTING	THEFT OF PROP > OR EQUAL \$100 <\$750 (SHOPLIFT-NOT EMP) PC31.03(e2A)
094633- 2021	5/29/2021	7401 SAMUELL BLVD	THEFT FROM MOTOR VEHICLE	BMV
094633- 2021	5/29/2021	7401 SAMUELL BLVD	DRUG/ NARCOTIC VIOLATIONS	POSS CONT SUB PEN GRP 1 <1G
094633- 2021	5/29/2021	7401 SAMUELL BLVD	ALL OTHER OFFENSES	RESIST ARREST SEARCH OR TRANSPORT
094633- 2021	5/29/2021	7401 SAMUELL BLVD	ALL OTHER OFFENSES	EVADING ARREST DETENTION
086150- 2021	5/17/2021	7401 SAMUELL BLVD	SHOPLIFTING	THEFT OF PROP > OR EQUAL \$100 <\$750 (SHOPLIFT-NOT EMP) PC31.03(e2A)
086150- 2021	5/17/2021	7401 SAMUELL BLVD	DRUG/ NARCOTIC VIOLATIONS	POSS CONT SUB PEN GRP 1 <1G
072590- 2021	4/26/2021	7401 SAMUELL BLVD	DRUG/ NARCOTIC VIOLATIONS	POSS CONT SUB PEN GRP 1 > OR EQUAL 4G<200G
070793- 2021	4/24/2021	7401 SAMUELL BLVD	SIMPLE ASSAULT	ASSAULT -PUB SERV (PEACE OFFICER/JUDGE)
070861- 2021	4/24/2021	7401 SAMUELL BLVD	APOWW (SOCIAL SERVICES REFERRAL)	APOWW (SOCIAL SERVICES REFERRAL)
023022- 2021	2/7/2021	7401 SAMUELL BLVD	SHOPLIFTING	THEFT OF PROP <\$2,500 2+PREV CONV (SHOPLFT-NOT EMP) PC31.03(e4D)

Incident #	Date	Address	NIBRS_CRIME	Description
023022- 2021	2/7/2021	7401 SAMUELL BLVD	DRUG/ NARCOTIC VIOLATIONS	POSS CONT SUB PEN GRP 1 <1G
023022- 2021	2/7/2021	7401 SAMUELL BLVD	DRUG/ NARCOTIC VIOLATIONS	POSS CONT SUB PEN GRP 1 <1G
023022- 2021	2/7/2021	7401 SAMUELL BLVD	DRUG/ NARCOTIC VIOLATIONS	POSS CONT SUB PEN GRP 3 < 28G
023022- 2021	2/7/2021	7401 SAMUELL BLVD	DRUG EQUIPMENT VIOLATIONS	POSSESSION OF DRUG PARAPHERNALIA
023022- 2021	2/7/2021	7401 SAMUELL BLVD	WARRANT HOLD (NOT A DPD WARRANT)	WARRANT HOLD (NOT A DPD WARRANT)
022231- 2021	2/6/2021	7401 SAMUELL BLVD	APOWW (SOCIAL SERVICES REFERRAL)	APOWW (SOCIAL SERVICES REFERRAL)
016833- 2021	1/28/2021	7401 SAMUELL BLVD	APOWW (SOCIAL SERVICES REFERRAL)	APOWW (SOCIAL SERVICES REFERRAL)
013151- 2021	1/22/2021	7401 SAMUELL BLVD	APOWW (SOCIAL SERVICES REFERRAL)	APOWW (SOCIAL SERVICES REFERRAL)
230488- 2020	12/27/2020	7401 SAMUELL BLVD	WARRANT HOLD (NOT A DPD WARRANT)	WARRANT HOLD (NOT A DPD WARRANT)
227129- 2020	12/21/2020	7401 SAMUELL BLVD	WARRANT HOLD (NOT A DPD WARRANT)	WARRANT HOLD (NOT A DPD WARRANT)
227129- 2020	12/21/2020	7401 SAMUELL BLVD	WARRANT HOLD (NOT A DPD WARRANT)	WARRANT HOLD (NOT A DPD WARRANT)
227129- 2020	12/21/2020	7401 SAMUELL BLVD	WARRANT DALLAS PD (ALIAS/CAPIAS)	WARRANT DALLAS PD (ALIAS/CAPIAS)
223875- 2020	12/15/2020	7401 SAMUELL BLVD	WARRANT HOLD (NOT A DPD WARRANT)	WARRANT HOLD (NOT A DPD WARRANT)
216095- 2020	12/3/2020	7401 SAMUELL BLVD	SHOPLIFTING	THEFT OF PROP > OR EQUAL \$100 <\$750 (SHOPLIFT-NOT EMP) PC31.03(e2A)
216095- 2020	12/3/2020	7401 SAMUELL BLVD	ALL OTHER OFFENSES	EVADING ARREST DETENTION
196183- 2020	11/2/2020	7401 SAMUELL BLVD	DRUG/ NARCOTIC VIOLATIONS	POSS MARIJUANA <2OZ
196183- 2020	11/2/2020	7401 SAMUELL BLVD	TRESPASS OF REAL PROPERTY	CRIMINAL TRESPASS

Incident #	Date	Address	NIBRS_CRIME	Description
196183- 2020	11/2/2020	7401 SAMUELL BLVD	ALL OTHER OFFENSES	RESIST ARREST SEARCH OR TRANSPORT
166114- 2020	9/18/2020	7401 SAMUELL BLVD	WARRANT HOLD (NOT A DPD WARRANT)	WARRANT HOLD (NOT A DPD WARRANT)
153403- 2020	8/29/2020	7401 SAMUELL BLVD	DRUG EQUIPMENT VIOLATIONS	POSSESSION OF DRUG PARAPHERNALIA
126066- 2020	7/18/2020	7401 SAMUELL BLVD	INTIMIDATION	ASSAULT -VERBAL THREAT
110445- 2020	6/23/2020	7401 SAMUELL BLVD	PUBLIC INTOXICATION	PUBLIC INTOXICATION
105754- 2020	6/16/2020	7401 SAMUELL BLVD	ROBBERY- INDIVIDUAL	ROBBERY OF INDIVIDUAL (AGG)
102963- 2020	6/11/2020	7401 SAMUELL BLVD	APOWW (SOCIAL SERVICES REFERRAL)	APOWW (SOCIAL SERVICES REFERRAL)
094822- 2020	5/29/2020	7401 SAMUELL BLVD	BURGLARY- BUSINESS	BURGLARY OF BUILDING - FORCED ENTRY
092671- 2020	5/25/2020	7401 SAMUELL BLVD	SHOPLIFTING	THEFT OF PROP > OR EQUAL \$100 <\$750 (SHOPLIFT-NOT EMP) PC31.03(e2A)
092786- 2020	5/25/2020	7401 SAMUELL BLVD	SHOPLIFTING	THEFT OF PROP > OR EQUAL \$750 <\$2,500 (SHOPLIFT-NOT EMP) PC31.03(e3)
092786- 2020	5/25/2020	7401 SAMUELL BLVD	WARRANT DALLAS PD (ALIAS/CAPIAS)	WARRANT DALLAS PD (ALIAS/CAPIAS)
089492- 2020	5/20/2020	7401 SAMUELL BLVD	WARRANT DALLAS PD (THEFT - SHOPLIFT)	WARRANT DALLAS PD (THEFT - SHOPLIFT)
085947- 2020	5/14/2020	7401 SAMUELL BLVD	APOWW (SOCIAL SERVICES REFERRAL)	APOWW (SOCIAL SERVICES REFERRAL)
083883- 2020	5/11/2020	7401 SAMUELL BLVD	WARRANT DALLAS PD (ALIAS/CAPIAS)	WARRANT DALLAS PD (ALIAS/CAPIAS)
083883- 2020	5/11/2020	7401 SAMUELL BLVD	WARRANT DALLAS PD (ALIAS/CAPIAS)	WARRANT DALLAS PD (ALIAS/CAPIAS)
075478- 2020	4/27/2020	7401 SAMUELL BLVD	COUNTERFEITING / FORGERY	FORGERY FINANCIAL INSTRUMENT
074159- 2020	4/25/2020	7401 SAMUELL BLVD	ALL OTHER OFFENSES	OTHER OFFENSE - MISDEMEANOR

Incident #	Date	Address	NIBRS_CRIME	Description
066548- 2020	4/12/2020	7401 SAMUELL BLVD	AGG ASSAULT - NFV	ASSAULT (AGG) -DEADLY WEAPON
043993- 2020	3/5/2020	7401 SAMUELL BLVD	SHOPLIFTING	THEFT OF PROP <\$2,500 2+CONV ENH (SHOPLIFT-NOT EMP) PC31.03(f)
043993- 2020	3/5/2020	7401 SAMUELL BLVD	WARRANT DALLAS PD (ALIAS/CAPIAS)	WARRANT DALLAS PD (ALIAS/CAPIAS)
038187- 2020	2/26/2020	7401 SAMUELL BLVD	APOWW (SOCIAL SERVICES REFERRAL)	APOWW (SOCIAL SERVICES REFERRAL)
032420- 2020	2/17/2020	7401 SAMUELL BLVD	TRESPASS OF REAL PROPERTY	CRIMINAL TRESPASS
030361- 2020	2/14/2020	7401 SAMUELL BLVD	TRESPASS OF REAL PROPERTY	CRIMINAL TRESPASS
026081- 2020	2/8/2020	7401 SAMUELL BLVD	TRESPASS OF REAL PROPERTY	CRIMINAL TRESPASS
005327- 2020	1/8/2020	7401 SAMUELL BLVD	SHOPLIFTING	THEFT OF PROP > OR EQUAL \$100 <\$750 (SHOPLIFT-NOT EMP) PC31.03(e2A)
256406- 2019	12/23/2019	7401 SAMUELL BLVD	WARRANT HOLD (OUTSIDE AGENCY)	WARRANT HOLD (OUTSIDE AGENCY)
251686- 2019	12/16/2019	7401 SAMUELL BLVD	PUBLIC INTOXICATION	PUBLIC INTOXICATION
248836- 2019	12/11/2019	7401 SAMUELL BLVD	PUBLIC INTOXICATION	PUBLIC INTOXICATION
232935- 2019	11/18/2019	7401 SAMUELL BLVD	PUBLIC INTOXICATION	PUBLIC INTOXICATION
231678- 2019	11/16/2019	7401 SAMUELL BLVD	DRUG/ NARCOTIC VIOLATIONS	POSS CONT SUB PEN GRP 1 <1G
231678- 2019	11/16/2019	7401 SAMUELL BLVD	DRUG/ NARCOTIC VIOLATIONS	POSS MARIJUANA <2OZ
231678- 2019	11/16/2019	7401 SAMUELL BLVD	WEAPON LAW VIOLATIONS	UNLAWFUL CARRYING WEAPON
231678- 2019	11/16/2019	7401 SAMUELL BLVD	WARRANT HOLD (OUTSIDE AGENCY)	WARRANT HOLD (OUTSIDE AGENCY)
185933- 2019	9/12/2019	7401 SAMUELL BLVD	SHOPLIFTING	THEFT OF PROP <\$2,500 2+PREV CONV (SHOPLFT-NOT EMP) PC31.03(e4D)

Incident #	Date	Address	NIBRS_CRIME	Description
185933- 2019	9/12/2019	7401 SAMUELL BLVD	WARRANT- DALLAS PD (CAPIAS)	WARRANT-DALLAS PD (CAPIAS)
179874- 2019	9/4/2019	7401 SAMUELL BLVD	SHOPLIFTING	THEFT OF PROP > OR EQUAL \$100 <\$750 (SHOPLIFT-NOT EMP) PC31.03(e2A)
156561- 2019	8/3/2019	7401 SAMUELL BLVD	WARRANT HOLD (OUTSIDE AGENCY)	WARRANT HOLD (OUTSIDE AGENCY)
126958- 2019	6/24/2019	7401 SAMUELL BLVD	AGG ASSAULT - NFV	ASSAULT (AGG) -PUBLIC SERVANT - (AGG, NON LAW ENF)
126958- 2019	6/24/2019	7401 SAMUELL BLVD	AGG ASSAULT - NFV	ASSAULT (AGG) -PUBLIC SERVANT - (AGG, NON LAW ENF)
115435- 2019	6/8/2019	7401 SAMUELL BLVD	APOWW	APOWW (SOCIAL SERVICES REFERRAL)
107330- 2019	5/29/2019	7401 SAMUELL BLVD	APOWW	APOWW (SOCIAL SERVICES REFERRAL)
105250- 2019	5/26/2019	7401 SAMUELL BLVD	APOWW	APOWW (SOCIAL SERVICES REFERRAL)
105350- 2019	5/26/2019	7401 SAMUELL BLVD	SHOPLIFTING	THEFT OF PROP <\$2,500 2+PREV CONV (SHOPLFT-NOT EMP) PC31.03(e4D)
093004- 2019	5/10/2019	7401 SAMUELL BLVD	SHOPLIFTING	THEFT OF PROP <\$2,500 2+PREV CONV (SHOPLFT-NOT EMP) PC31.03(e4D)
058488- 2019	3/24/2019	7401 SAMUELL BLVD	SHOPLIFTING	THEFT OF PROP > OR EQUAL \$100 <\$750 (SHOPLIFT-NOT EMP) PC31.03(e2A)
058823- 2019	3/24/2019	7401 SAMUELL BLVD	WARRANT DALLAS PD (OTHERS)	WARRANT DALLAS PD (OTHERS)
057923- 2019	3/23/2019	7401 SAMUELL BLVD	SHOPLIFTING	THEFT OF PROP > OR EQUAL \$100 <\$750 (SHOPLIFT-NOT EMP) PC31.03(e2A)
058046- 2019	3/23/2019	7401 SAMUELL BLVD	SHOPLIFTING	THEFT OF PROP > OR EQUAL \$100 <\$750 (SHOPLIFT-NOT EMP) PC31.03(e2A)
058046- 2019	3/23/2019	7401 SAMUELL BLVD	WARRANT HOLD (OUTSIDE AGENCY)	WARRANT HOLD (OUTSIDE AGENCY)
057164- 2019	3/22/2019	7401 SAMUELL BLVD	SHOPLIFTING	THEFT OF PROP <\$2,500 2+PREV CONV (SHOPLFT-NOT EMP) PC31.03(e4D)
057404- 2019	3/22/2019	7401 SAMUELL BLVD	SHOPLIFTING	THEFT OF PROP > OR EQUAL \$100 <\$750 (SHOPLIFT-NOT EMP) PC31.03(e2A)

Incident #	Date	Address	NIBRS_CRIME	Description
051619- 2019	3/15/2019	7401 SAMUELL BLVD	APOWW	APOWW (SOCIAL SERVICES REFERRAL)
041973- 2019	3/2/2019	7401 SAMUELL BLVD	PUBLIC INTOXICATION	PUBLIC INTOXICATION
040363- 2019	2/27/2019	7401 SAMUELL BLVD	DRUG/ NARCOTIC VIOLATIONS	POSS CONT SUB PEN GRP 1 > OR EQUAL 4G<200G
040363- 2019	2/27/2019	7401 SAMUELL BLVD	DRUG/ NARCOTIC VIOLATIONS	POSS CONT SUB PEN GRP 3 < 28G
040363- 2019	2/27/2019	7401 SAMUELL BLVD	WEAPON LAW VIOLATIONS	UNLAWFUL CARRYING WEAPON
040363- 2019	2/27/2019	7401 SAMUELL BLVD	WARRANT HOLD (OUTSIDE AGENCY)	WARRANT HOLD (OUTSIDE AGENCY)
033810- 2019	2/18/2019	7401 SAMUELL BLVD	PUBLIC INTOXICATION	PUBLIC INTOXICATION
033110- 2019	2/17/2019	7401 SAMUELL BLVD	WARRANT HOLD (OUTSIDE AGENCY)	WARRANT HOLD (OUTSIDE AGENCY)
033110- 2019	2/17/2019	7401 SAMUELL BLVD	WARRANT HOLD (OUTSIDE AGENCY)	WARRANT HOLD (OUTSIDE AGENCY)
029785- 2019	2/13/2019	7401 SAMUELL BLVD	PUBLIC INTOXICATION	PUBLIC INTOXICATION
029785- 2019	2/13/2019	7401 SAMUELL BLVD	WARRANT HOLD (OUTSIDE AGENCY)	WARRANT HOLD (OUTSIDE AGENCY)
029785- 2019	2/13/2019	7401 SAMUELL BLVD	WARRANT HOLD (OUTSIDE AGENCY)	WARRANT HOLD (OUTSIDE AGENCY)
029785- 2019	2/13/2019	7401 SAMUELL BLVD	WARRAŃT- DALLAS PD (ALIAS)	WARRANT-DALLAS PD (ALIAS)
022523- 2019	2/2/2019	7401 SAMUELL BLVD	PUBLIĆ INTOXICATION	PUBLIC INTOXICATION

#### **Market Value Analysis**

Market Value Analysis is a tool to aid residents and policymakers in understanding the elements of their local residential real estate markets. It is an objective, data-driven tool built on local administrative data and validated with local experts. The analysis was prepared for the City of Dallas by The Reinvestment Fund. Public officials and private

#### Z201-230(LG)

actors can use the MVA to target intervention strategies more precisely in weak markets and support sustainable growth in stronger markets. The MVA identifies nine market types (A through I) on a spectrum of residential market strength or weakness. As illustrated in the attached MVA map, the colors range from purple representing the strongest markets to orange, representing the weakest markets. The subject site is uncategorized. Properties located in the general area surrounding the area of request are also within Category "E" to the south and further north, and Category "D" and "F" properties northwest of the area of request.

### **List of Officers/Partners/Principals**

Wal-Mart Real Estate Business Trust

Tim Skinner, President and Chief Financial Officer Jessica Rancher, Vice President David L. Reading, Assistant Secretary Dan Rice, Assistant Secretary

#### CPC ACTION JUNE 17, 2021

**Motion:** It was moved to recommend **approval** of the renewal of Specific Use Permit No. 2048 for the sale of alcoholic beverages in conjunction with a general merchandise or food store 100,000 square feet or more for a four-year period, subject to conditions on property zoned an RR-D-1 Regional Retail District with a D-1 Liquor Control Overlay, on the south line of East R. L. Thornton Freeway and west of South Buckner Boulevard.

Maker: Jackson Second: Blair

Result: Carried: 11 to 0

For: 11 - MacGregor, Hampton, Johnson, Shidid,

Carpenter, Jackson, Blair, Jung, Suhler, Garcia,

Rubin

Against: 0

Absent: 3 - Stinson, Schwope, Murphy

Vacancy: 1 - District 10

Notices:Area:400Mailed:68Replies:For:0Against:2

**Speakers**: For: Lauren Nuffer, 13455 Noel Rd., Dallas, TX, 75240

Ivan Jaime, 16503 Nacogdoches Rd., San Antonio, TX, 78247

Drew Marshall, 2608 SE J St., Bentonville, AR, 72712

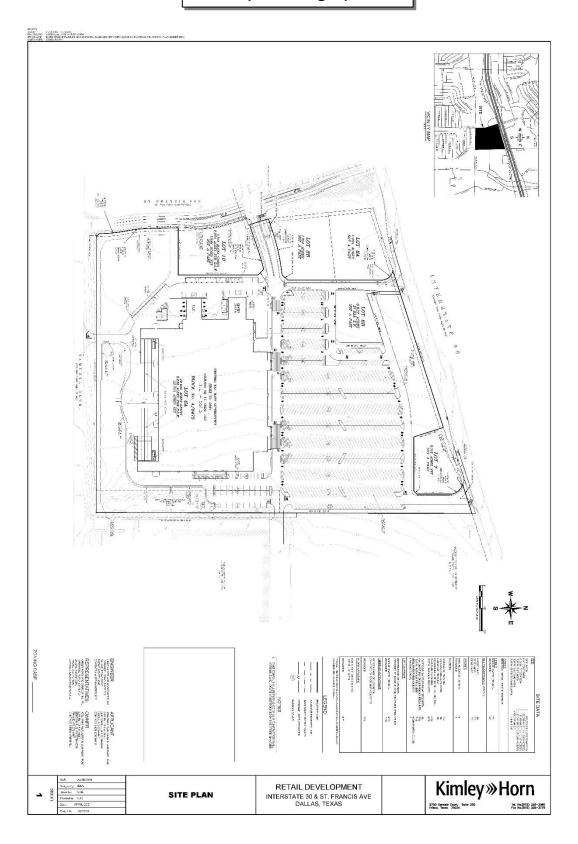
For (Did not speak): Tori Botticelli, 7401 Samuell Blvd., Dallas, TX, 75228

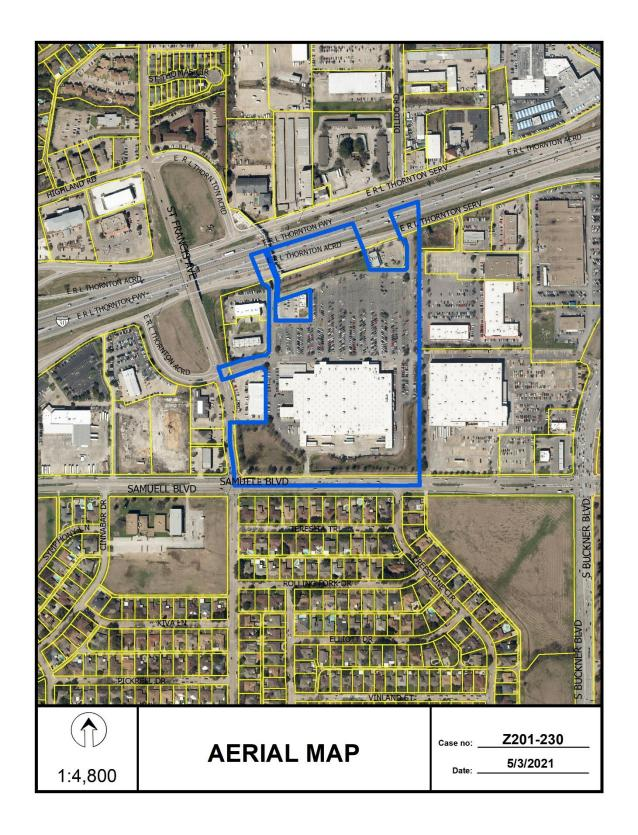
Against: None

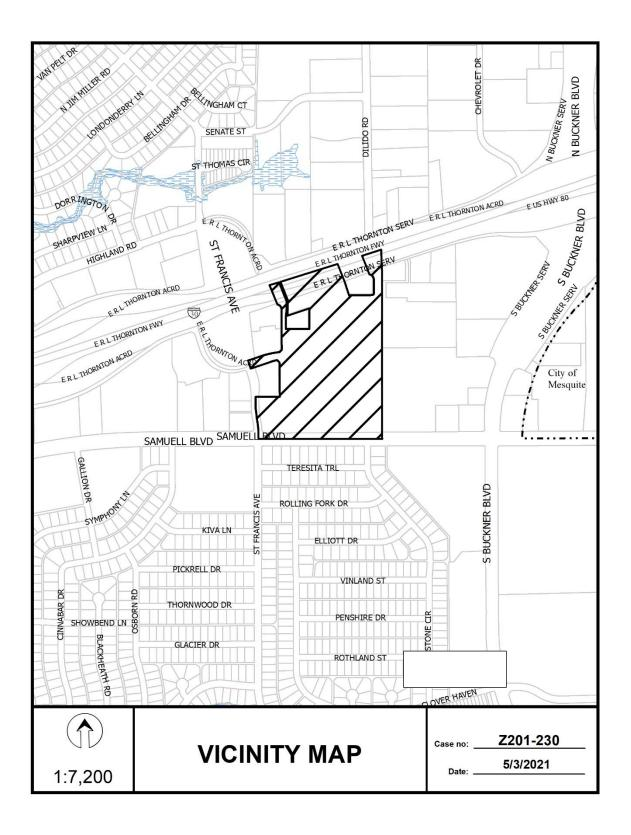
#### **CPC RECOMMENDED SUP CONDITIONS**

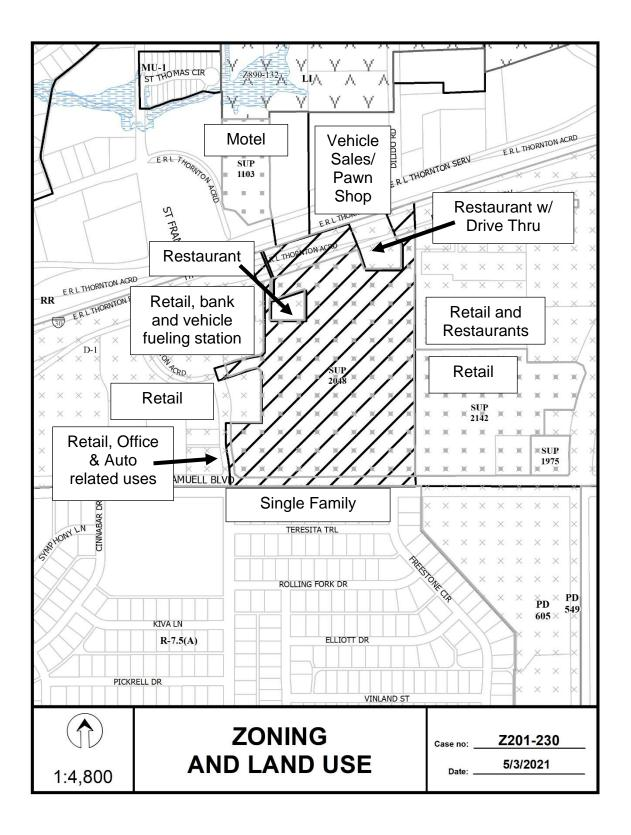
- 1. <u>USE:</u> The only use authorized by this specific use permit is the sale of alcoholic beverages in conjunction with a general merchandise or food store 100,000 square feet or more.
- 2. <u>SITE PLAN:</u> Use and development of the Property must comply with the attached site plan.
- 3. <u>TIME LIMIT</u>: This specific use permit expires on August 11, 2025 (four years from the passage of this ordinance).
- 4. <u>MAINTENANCE:</u> The Property must be properly maintained in a state of good repair and neat appearance.
- 5. <u>GENERAL REQUIREMENTS:</u> Use of the Property must comply with all federal and state laws and regulations, and with all ordinances, rules, and regulations of the City of Dallas.

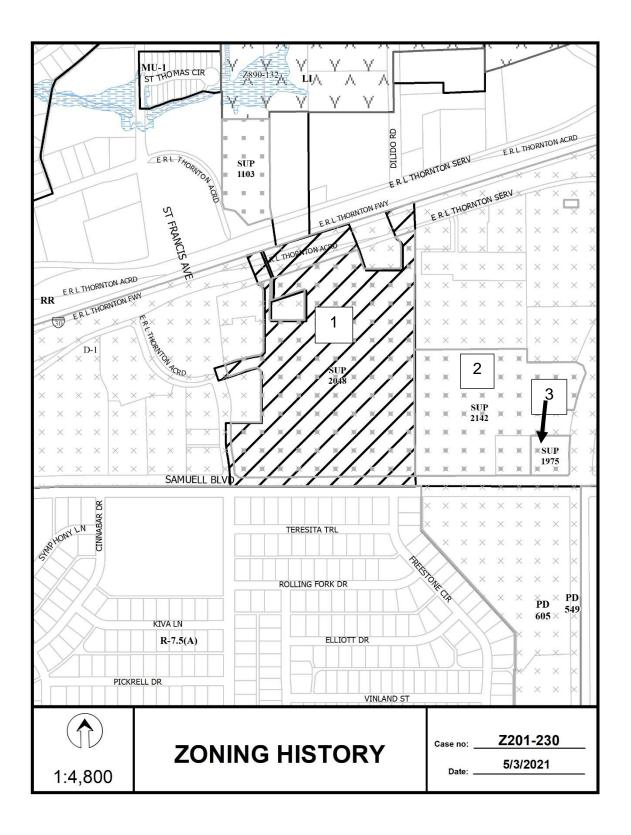
# EXISTING SITE PLAN (No Changes)

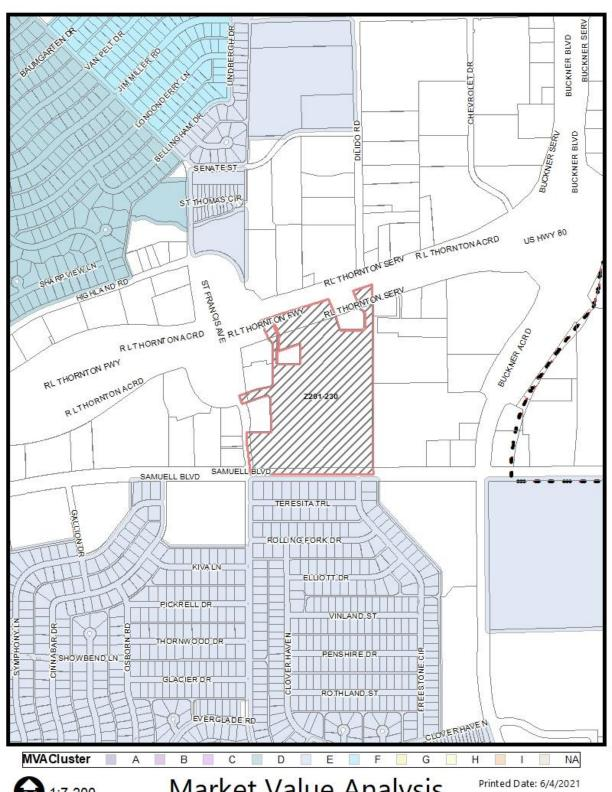






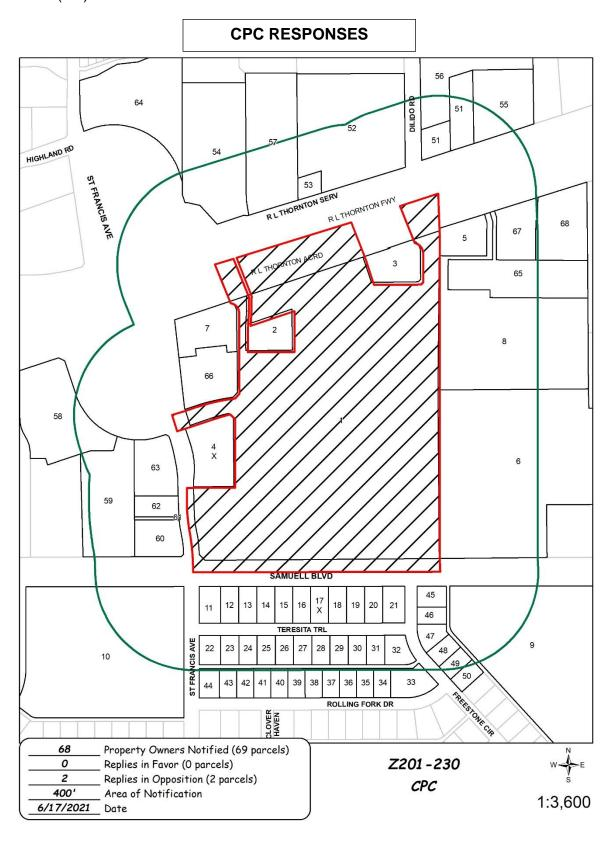






1:7,200

Market Value Analysis



06/16/2021

# Reply List of Property Owners Z201-230

68 Property Owners Notified 0 Property Owners in Favor 2 Property Owners Opposed

Reply	Label #	Address		Owner
	1	9100	E R L THORNTON FWY	WAL MART REAL EST BUS TR
	2	8950	E R L THORNTON FWY	Taxpayer at
	3	9210	E R L THORNTON FWY	WAM JERI A FAMILY TRUST &
Χ	4	3940	ST FRANCIS AVE	SHOQUIST PROPERTIES LP
	5	9214	E R L THORNTON FWY	Taxpayer at
	6	5555	S BUCKNER BLVD	NNN DALLAS TX OWNER LP
	7	8930	E R L THORNTON FWY	8930 RL THORNTON LLC &
	8	9208	E R L THORNTON FWY	Taxpayer at
	9	5204	S BUCKNER BLVD	HEB GROCERY COMPANY LP
	10	6810	SAMUELL BLVD	CHRISTIAN STRONGHOLD BAPTIST
				CHURCH
	11	7105	TERESITA TRL	FLETCHER ARGELL ETAL
	12	7111	TERESITA TRL	THOMAS K T
	13	7117	TERESITA TRL	RAMOS RUFINO
	14	7123	TERESITA TRL	CUSTARD SANDRA KAY
	15	7129	TERESITA TRL	BAKER VONCIEL C LIFE ESTATE
	16	7135	TERESITA TRL	QUEST TRUST COMPANY &
X	17	7141	TERESITA TRL	RAMIREZ RUBY
	18	7147	TERESITA TRL	WHITEHEAD KELLY JOE
	19	7153	TERESITA TRL	ADEYOJU EMMANUEL ETUX
	20	7159	TERESITA TRL	MURILLO PABLO JR
	21	7165	TERESITA TRL	MARSHALL LENWOOD &
	22	7106	TERESITA TRL	WASHINGTON SYLVESTER & ZELMA B
	23	7112	TERESITA TRL	BROWN MARK D & DEBRA D
	24	7118	TERESITA TRL	COLLINS LAURINE H LF EST
	25	7124	TERESITA TRL	MILLER KEITH
	26	7130	TERESITA TRL	SANDERS TRAVIS G & JO ANN

#### 06/16/2021

Reply	Label #	Address		Owner
	27	7136	TERESITA TRL	GARCIA SERGIO M &
	28	7142	TERESITA TRL	FLORES RAMON H & ROSA U
	29	7148	TERESITA TRL	LEANOS JOSE JR
	30	7154	TERESITA TRL	HILL CE ESTER & EUNICE
	31	7160	TERESITA TRL	TAING AN & PHA
	32	7166	TERESITA TRL	OSBORNE KENNETH L EST OF
	33	7177	ROLLING FORK DR	NEWMAN TERENCE T
	34	7165	ROLLING FORK DR	LANE LOIS H
	35	7159	ROLLING FORK DR	FLORES ELVIRA
	36	7153	ROLLING FORK DR	JOHNSON HOWARD E & DEZZIE L
	37	7147	ROLLING FORK DR	Taxpayer at
	38	7141	ROLLING FORK DR	GARCIA SERGIO M
	39	7135	ROLLING FORK DR	TOMPKINS DOLORES
	40	7129	ROLLING FORK DR	Taxpayer at
	41	7123	ROLLING FORK DR	TRENT WILLIAM D & WILMA J
	42	7117	ROLLING FORK DR	TIPTON CATHLEEN
	43	7111	ROLLING FORK DR	CHENG JASON
	44	7105	ROLLING FORK DR	MAYES QUINCY LAVELL
	45	5430	FREESTONE CIR	Taxpayer at
	46	5424	FREESTONE CIR	PERRY ELLEN MARIE
	47	5418	FREESTONE CIR	COMBEST KENNETH ROYCE
	48	5412	FREESTONE CIR	Taxpayer at
	49	5406	FREESTONE CIR	RENDON EDWARD & SUSANA
	50	5330	FREESTONE CIR	CARR MARGARET
	51	9103	E R L THORNTON FWY	PAWN TX INC
	52	9001	E R L THORNTON FWY	LAMPLIGHTER MOTEL LTD
	53	9001	E R L THORNTON FWY	SINNI CORPORATION
	54	8901	E R L THORNTON FWY	NORTHSTAR HOTELS LLC
	55	9125	E R L THORNTON FWY	9125 THORNTON LLC
	56	3830	DILIDO RD	THESEUS HOLDINGS INC
	57	8951	E R L THORNTON FWY	PS TEXAS HOLDINGS LTD

## Z201-230(LG)

#### 06/16/2021

Reply	Label #	Address		Owner
	58	8640	E R L THORNTON FWY	SIERRA HTZD LLC
	59	8640	E R L THORNTON FWY	Taxpayer at
	60	4025	ST FRANCIS AVE	RAE STRATEGIES CORP
	61	4020	ST FRANCIS AVE	Taxpayer at
	62	3949	ST FRANCIS AVE	3949 ST FRANCIS LLC
	63	3939	ST FRANCIS AVE	FIDELITY BANK NATL ASSOC
	64	3550	ST FRANCIS AVE	Taxpayer at
	65	9222	E R L THORNTON FWY	TS BUCKNER LLC
	66	3936	ST FRANCIS AVE	WAL MART REAL EST BUS TR
	67	9226	E R L THORNTON FWY	BANK OF AMERICA NA
	68	9310	E R L THORNTON FWY	DOCKSIDE THREADING INC